MINUTES OF MEETING OF BOARD OF DIRECTORS FEBRUARY 16, 2023

THE STATE OF TEXAS	§
COUNTY OF HARRIS	§
HARRIS COUNTY MUNICIPAL UTILITY DISTRICT NO. 132	§

The Board of Directors (the "Board") of Harris County Municipal Utility District No. 132 (the "District") met in regular session, open to the public, at the Atascocita Waste Water Treatment Plant, 5003 Atascocita Road, Humble, TX 77346, at 3:00 p.m. on February 16, 2023, whereupon the roll was called of the members of the Board, to-wit:

Tim Stine, President
Don House, Vice President
Gregg Mielke, Secretary
Michael Whitaker, Assistant Secretary
Joey Lopez, Assistant Secretary

All members of the Board were present, except Director Whitaker, thus constituting a quorum. Also attending all or parts of the meeting were Mr. Matthew Moran, resident; Mr. Chris Feriante and Mr. Cyrus Puffer, visitors; Mr. Luis Guerrero and Mr. Miguel Hernandez of G&A Boring Direccional, LLC ("G&A"); Mr. Bob Thomas and Mr. Drew Thomas of Thomas Safety Consulting, LLC, owner's representative for the District; Mr. Nick Bailey of BGE, Inc. ("BGE"), engineers for the District; Ms. Lina Loaiza of Bob Leared Interests, Tax Assessor and Collector for the District ("Bob Leared"); Ms. Karrie Kay of Myrtle Cruz, Inc. ("MCI"), bookkeepers for the District; Mr. Allen Jenkins and Mr. Fred Richardson of Inframark ("Inframark"), operator of the District's facilities; and Ms. Kathleen Ellison and Ms. Jane Maher of Norton Rose Fulbright US LLP ("NRF"), attorneys for the District.

Call to Order. The President called the meeting to order in accordance with notice posted pursuant to law, copies of certificates of posting of which are attached hereto as *Exhibit A*, and the following business was transacted:

1. **Public Comments**. The President recognized Mr. Moran, who stated that he received a high water bill due to a break on his side of the water meter. He stated that he contacted Inframark and is seeking help regarding his bill. Mr. Jenkins stated that Mr. Moran was credited \$379 off his bill and that most of the remaining bill is from the surface water conversion fee. He noted that a payment plan was offered. Discussion ensued. Director House noted that had Mr. Moran set up the account for his smart meter, he would have been notified of the leak. The Board took no action on the request, and Mr. Moran left the meeting.

The President recognized Mr. Feriante, who stated that he works with the University of Houston and discussed a new water treatment product for water disinfection. He stated that he is talking to different communities to gauge interest in participation. He noted that he has received a grant which covers installing the new product at water plants serving four million connections. Discussion ensued. It was the consensus of the Board to place an item on the March agenda. Mr. Feriante stated that he would coordinate with Mr. Jenkins.

2. **Minutes.** Proposed minutes of the meeting of January 19, 2023, previously distributed to the Board, were presented for approval. Upon motion by Director Mielke, seconded

by Director House, after full discussion and the question being put to the Board, the Board voted unanimously to approve the minutes of the meeting of January 19, 2023, as revised.

3. Review Tax Assessor and Collector's Report and authorize payment of certain bills. The President recognized Ms. Loaiza, who reviewed with the Board the Tax Assessor and Collector's Report, a copy of which is attached hereto as *Exhibit B*. She reported that 92.2% of the District's 2022 taxes had been collected as of January 31, 2023.

Upon motion by Director Mielke, seconded by Director House, after full discussion and the question being put to the Board, the Board voted unanimously to approve the Tax Assessor and Collector's Report and to authorize payment of check numbers 1132 through 1151 from the Tax Account to the persons, in the amounts, and for the purposes stated in the report.

4. **Review Bookkeeper's Report, authorize payment of bills and approve Investment Report.** The President recognized Ms. Kay, who presented to and reviewed the Bookkeeper's Report, the Investment Report, and the Deposit Collateral Report, copies of which are attached hereto as *Exhibit C.*

Upon motion by Director Lopez, seconded by Director Mielke, after full discussion and the question being put to the Board, the Board voted unanimously to accept the Bookkeeper's Report and to authorize payment of check numbers 1397 through 1419 from the Operating Account to the persons, in the amounts, for the purposes stated therein.

- 5. Review Operations Report and authorize District maintenance and termination of delinquent accounts. The President recognized Mr. Jenkins, who reviewed the Operations Report for January 2023, a copy of which is attached as *Exhibit D*. He reported a 98% accountability for the period December 30, 2022 through January 27, 2023.
- Mr. Jenkins reviewed the Executive Summary, the Major Maintenance Summary for January, and the delinquencies. He reported that 118 letters were mailed, 76 delinquent tags were hung, and 14 accounts were disconnected for non-payment.
- Mr. Jenkins provided an update on the smart meter installations for commercial accounts. He stated that 27 2-inch meters were installed and 15 1.5-inch meters were installed.
- Mr. Jenkins reported that he spoke with a resident regarding a sewer stoppage along Allegro Shores that occurred on January 28, 2023. He stated that he resident called Inframark regarding reimbursement. The Board directed Mr. Jenkins to get more information from the resident.

Upon motion by Director Mielke, seconded by Director House, after full discussion and the question being put to the Board, the Board voted unanimously to approve the Operations Report and to approve termination of the delinquent accounts in accordance with the terms of the District's Rate Order.

6. Report of Owner's Representative on construction progress and any necessary action. The President recognized Mr. Bob Thomas, who provided an update on the Waterline Replacement, Phase 3 project. He stated that he is working with the contractor, G&A Boring Direccional, to communicate with homeowners. Mr. Guerrero stated that G&A hit a waterline last Wednesday and that the line was repaired. He noted that the bore machine broke

last Thursday and that another bore machine is being delivered tomorrow. He presented an updated construction schedule, a copy of which is attached hereto as *Exhibit E*.

7. **Consider amended maintenance contract with Stuckey's and any necessary action.** The President recognized Ms. Ellison, who presented to and reviewed with the Board the Second Amended and Restated Maintenance Services Agreement (the "Maintenance Services Agreement"), a copy of which is attached hereto as *Exhibit F*. She noted that the Maintenance Services Agreement was amended to increase the frequency of mowing for the portion of the ditch included in the Point Hole 2 culvert crossing project.

Upon motion by Director Mielke, seconded by Director Lopez, after full discussion and the question being put to the Board, the Board voted unanimously to approve the Maintenance Services Agreement.

- 8. Review Engineer's Report, authorize necessary capital projects, authorize capacity commitments, review bids and award construction contracts. The President recognized Mr. Bailey, who presented to and reviewed with the Board the Engineer's Report, a copy of which is attached hereto as *Exhibit G*.
 - Mr. Bailey stated that BGE will begin the 2023 tank inspections next month.
- Mr. Bailey reported on the Waterline Replacement, Phase 3 project and stated that the Notice to Proceed was issued on January 24 to the contractor, G&A, who have mobilized to start work on the project. He presented Pay Estimate No. 1 in the amount of \$142,193.35 for approval.
- Mr. Bailey reported on the Waterline Replacement, Phase 4 project and stated that BGE has now submitted the project for agency review. He noted that Phase 4 will fill in the remaining areas between the first three phases and will have a similar quantity of waterline replacement as Phase 3.
- Mr. Bailey discussed the Lift Station No. 1 Site Improvements. He stated that the contractor, C3 Constructors, LLC, is substantially complete with the project and that the gate was installed earlier this week, and the Texas Department of Transportation ("TxDOT") has installed the new driveway. He presented Pay Estimate No. 3 in the amount of \$36,697.50 and an invoice in the amount of \$1,485.00 to Ninyo & Moore for construction materials testing services. He reported that the color of the new brick fence does not appear to exactly match the color of the existing brick and that BGE asked the contractor about the issue and were told that the same fence subcontractor was used, Fencecrete, and the same model and model number as in the original fence. He stated that the contractor said that it is the closest match available today, that the lot and die of a brick run is always a bit different, and the color will lighten over time. He reviewed pictures of the fence, copies of which are attached hereto as Exhibit H. The President presented an email and photos regarding the fence from Director Whitaker, copies of which are attached hereto as Exhibit I. The President stated that Director Whitaker suggests deferring payment to the contractor this month and meeting with the brick supplier on location next week. Mr. Bailey stated that he will set up a site meeting with the President, Director Whitaker, the contractor and Fencecrete. Ms. Kay stated that she will hold the check to C3 Constructors, LLC.
- Mr. Bailey reported on the Drainage Channel Culvert Crossing near Point Hole 2. He stated that the contractor, Specialty Construction TX, LLC, is complete with work on the project. He presented Pay Estimate No. 1 & Final in the amount of \$96,836.30 and invoices in the amount of \$3,585.00 and \$1,185.00 to Ninyo & Moore for construction materials testing services. He

reviewed an updated exhibit of the drainage channel showing flowlines at various numbered locations, a copy of which is attached hereto as *Exhibit J*. He noted that there remains some standing water in the new culvert crossing due to higher flowlines in the downstream culverts. Discussion ensued regarding the area between crossing locations 2 and 3 being regraded and the area between crossing locations 4 and 6 possibly needing regrading. Mr. Bailey stated that he will look at what can be done at crossing locations 4 and 5 and provide a recommendation at the next meeting.

- Mr. Bailey reported on the Pine Green Lane Sanitary Sewer Replacement. He stated that the Notice to Proceed was issued to the contractor, Bull-G Construction, LLC, on January 23, 2023. He noted that the contractor will be mobilizing next week to begin construction.
- Mr. Bailey discussed the Additional Drainage Areas. He reported that following a conversation last month with Eric Heppen of Harris County Precinct 3, BGE obtained additional survey topo shots of the drainage channel between the bulkhead/weir and the outfall at Atascocita Shores Drive. He noted that BGE will clean up the data and send it to him to continue the dialogue regarding a possible partnership on improvements to the drainage channel.
- Mr. Bailey reported on Atascocita Joint Operations Board ("AJOB") meeting and stated that the board will meet next Tuesday. He stated that the WWTP rehabilitation project is under construction.

Upon motion by Director Mielke, seconded by Director Lopez, after full discussion and the question being put to the Board, the Board voted unanimously to: (1) approve the Engineer's Report; (2) approve Pay Estimate No. 1 for Waterline Replacement, Phase 3 in the amount of \$142,193.35; (3) approve the invoice from Ninyo & Moore for construction materials testing services for Lift Station No. 1 Site Improvements in the amount of \$1,485.00; (4) approve Pay Estimate No. 1 & Final for Drainage Channel Culvert Crossing near Point Hole 2 in the amount of \$96,836.30; and (5) approve invoices to Ninyo & Moore for Drainage Channel Culvert Crossing near Point Hole 2 in the amounts of \$3,585.00 and \$1,185.00.

- 9. **Consider FM 1960 Widening issues, including change orders and contractor damages.** Mr. Bailey stated that BGE is still working to submit the second invoice to TxDOT. He noted that the Standard Utility Agreement may need to be amended.
 - Ms. Ellison stated that she is working on the receivables from Tetra Tech.

Discussion ensued regarding G&A damaging a waterline while boring. Mr. Jenkins stated that 654,000 gallons of water were lost. It was the consensus of the Board to have NRF prepare a letter to G&A to let them know that the Board isn't charging them for the loss but may charge them for future losses.

- 10. **Discuss and take action in connection with District communications and website.** The President stated that he coordinated with Mr. Bailey a notice of the Phase 3 Waterline Replacement Project posted to the website. He also stated the most recent audit needs to be posted.
- 11. **Discuss establishing digital data file storage capability for MUD 132 records.**Ms. Ellison stated that she previously distributed the record retention schedules to the Board. Discussion ensued.

- 12. **Designation of Records Management Officer.** The Board discussed the designation of a Records Management Officer. Upon motion by Director Mielke, seconded by Director House, after full discussion and the question being put to the Board, the Board voted unanimously to appoint Director Lopez as the Records Management Officer.
- 13. **Report on AWBD winter conference.** The Board discussed the AWBD winter conference.
- 14. **Other director and consultant reports.** Mr. Bailey reported on new lead and copper rules. He stated that BGE will provide more information in the future and that the first requirement is to take inventory of the District's waterline leads for every connection. He noted that the deadline is October 16, 2024.

THERE BEING NO FURTHER BUSINESS TO COME BEFORE THE BOARD, the meeting was adjourned.

* *

The above and foregoing minutes were passed and approved by the Board of Directors on March 16, 2023.

President, Board of Directors

ATTEST:

Secretary, Board of Directors

(DISTRICT SEAL)

HARRIS COUNTY MUNICIPAL UTILITY DISTRICT NO. 132 NOTICE

In accordance with chapter 551, Texas Government Code and Section 49.063, Texas Water Code, both as amended, take notice that the Board of Directors of Harris County Municipal Utility District No. 132 will meet in regular session, open to the public, at the **Atascocita Waste Water Treatment Plant, 5003 Atascocita Road, Humble, Texas 77346**, at **3:00 p.m.** on Thursday, **February 16, 2023**. At this meeting, the Board will consider the following matters:

- 1. Receive comments from the public (3 minutes maximum per person);
- 2. Approve minutes of meetings of January 19, 2023;
- 3. Approve Tax Assessor and Collector's Report, authorize payment of bills, and transfer of accounts to uncollectible roll;
- 4. Approve Bookkeeper's Report, authorize payment of bills, review investment report and any necessary changes;
- 5. Approve Operations Report, and authorize District maintenance and termination of delinquent accounts;
- 6. Report of Owner's Representative on construction progress and any necessary action;
- 7. Consider amended maintenance contract with Stuckey's and any necessary action;
- 8. Approve Engineer's Report, authorize necessary capital projects, authorize capacity commitments; review bids and award construction contracts;
- 9. Consider FM 1960 Widening issues, including change orders and contractor damages;
- 10. Discuss and take action in connection with District communications and website;
- 11. Discuss establishing digital data file storage capability for MUD 132 records;
- 12. Designation of Records Management Officer;
- 13. Report on AWBD winter conference;
- 14. Other director and consultant reports, and such other matters as may properly come before it.



Exhibit A

If, during the course of the meeting covered by this Notice, the Board should determine that a closed or executive session of the Board should be held or is required in relation to any agenda item included in this Notice, then such closed or executive meeting or session, as authorized by the Texas Open Meetings Act, will be held by the Board at the date, hour, and place given in this Notice concerning any and all subjects for any and all purposes permitted by Sections 551.071-551.084 of the Texas Government Code and the Texas Open Meetings Act, including, but not limited to, Section 551.071 - for the purpose of a private consultation with the Board's attorney on any or all subjects or matters authorized by law.

Persons with disabilities who plan to attend this meeting and would like to request auxiliary aids or services are requested to contact the District's paralegal at (713) 651-5589 at least three business days prior to the meeting so that appropriate arrangements can be made.

CERTIFICATE OF POSTING NOTICE OF MEETING OF BOARD OF DIRECTORS

THE STATE OF TEXAS
COUNTY OF HARRIS
HARRIS COUNTY MUNICIPAL UTILITY DISTRICT NO. 132

ကကက

I hereby certify that on February 13 2023 I posted the Notice of District Municipal Utility Meeting of the Board of Directors of Harris County is attached hereto, in a glass enclosed of which 132, a true copy No. plant at District's water grounds of the board located on the bulletin Rebawood, Humble, Texas, within said political subdivision, as required by law. EXECUTED this 13 day of February 2023. 8502

Olen Luskte

Jane Maher

From: Russell Lambert <russ@texasnetwork.com>

Sent: Thursday, February 9, 2023 1:06 PM

To: Jane Maher

Cc: The Texas Network; Solana Morton

Subject: RE: HCMUD No. 132 February Posting

Posted

https://www.hcmud132.com/meetings/index.html

From: Jane Maher < jane.maher@nortonrosefulbright.com>

Sent: Thursday, February 9, 2023 12:37 PM **To:** Russell Lambert <russ@texasnetwork.com>

Cc: The Texas Network <support@texasnetwork.com>; Solana Morton <solana.morton@nortonrosefulbright.com>

Subject: HCMUD No. 132 February Posting

Hi Russ,

Please post the attached agenda to the website and return the COP at your earliest convenience.

Thanks,

Jane Maher | Senior Paralegal Norton Rose Fulbright US LLP 1301 McKinney, Suite 5100, Houston, Texas 77010-3095, United States Tel +1 713 651 5589 | Fax +1 713 651 5246 jane.maher@nortonrosefulbright.com

NORTON ROSE FULBRIGHT

Law around the world nortonrosefulbright.com

CONFIDENTIALITY NOTICE: This email, including any attachments, is confidential and may be privileged. If you are not the intended recipient please notify the sender immediately, and please delete it; you should not copy it or use it for any purpose or disclose its contents to any other person. Norton Rose Fulbright entities reserve the right to monitor all email communications through their networks.

Norton Rose Fulbright Australia, Norton Rose Fulbright LLP, Norton Rose Fulbright Canada LLP, Norton Rose Fulbright South Africa Inc and Norton Rose Fulbright US LLP are separate legal entities and all of them are members of Norton Rose Fulbright Verein, a Swiss verein. Norton Rose Fulbright Verein helps coordinate the activities of the members but does not itself provide legal services to clients. Details of each entity, with certain regulatory information, are available at nortonrosefulbright.com.

HARRIS COUNTY M.U.D. #132 TAX ASSESSOR/COLLECTOR'S REPORT

1/31/2023

Adjustments <u>45,800.77</u> <u>572,925.67</u>

\$

56,303.52

Total Taxes Receivable \$ 596,501.46

Taxes Receivable at: 1/31/2023 \$ 65,342.02

2022 Receivables:

Debt Service

Taxes Receivable: 8/31/2022

Maintenance 44,371.37

bob leared interests

11111 Katy Freeway, Suite 725 Phone: (713) 932-9011 Houston, Texas 77079-2197 Fax: (713) 932-1150

		Month of 1/2023	Fiscal to Date 6/01/2022 - 1/31/2023
Beginning Cash Balance	\$	252,904.41	80,614.54
Receipts:			
Current & Prior Years Taxes Penalty & Interest Additional Collection Penalty Stale Dated Checks Overpayments Funds Pending Certification Refund - due to adjustments Unpaid Account Notice to Purchaser Rendition Penalty Refund Rendition Penalty	-	252,945.46 32.85 29.41 299.96 1,495.78 234.81 33.53 .39	522,264.95 1,551.16 1,448.99 185.15 1,725.60 2.00 14,628.25 234.81 10.00 98.12 .39
TOTAL RECEIPTS	\$	255,072.19	542,149.42
Disbursements:			
Atty's Fees, Delq. collection CAD Quarterly Assessment Publications, Legal Notice Refund - due to adjustments Refund - due to overpayments Tax A/C Bond Premium Transfer to General Fund Tax Assessor/Collector Fee Unpaid Account Rendition Penalty CAD Portion Postage/Deliveries Supplies Audit Preparation Additional Services - BLI Records Maintenance Copies Notice to Purchaser Mileage Expense Meeting Attendance Envelopes - May Del Stmts Check Cost Delinquent Report Assistance Positive Pay Tax Code 26.16 & 26.17		390.10 .32 1,424.57 200,000.00 2,370.41 234.81 124.21 233.70 45.00 469.34 10.00 51.31	1,450.26 3,054.00 850.90 13,289.71 1,424.57 400.00 275,000.00 18,783.73 234.81 5.35 1,953.01 658.98 250.00 375.00 120.00 975.88 10.00 405.18 240.00 64.50 110.25 310.00 200.00 330.00
TOTAL DISBURSEMENTS	(\$	205,708.77)	(320,496.13)
CASH BALANCE AT: 1/31/2023	\$_	302,267.83	302,267.83

Additional disbursements for the month January, 2023

Check@	Payee	Description		Amount
T	axpayer	Unpaid Account		234.81
TOTAL DISBURS	SEMENTS		\$	234.81
Cash Balance	at 1/31/2023		\$_	302,267.83

Disbursements for month of February, 2023

Check@	Payee	Description	Amount
	W/T to General Fund 2/15/23	Transfer to General Fund \$	205,000.00
1132	PBFCM	Atty's Fees, Delq. collection	102.27
1133	Barrett Michael J	Refund - due to adjustments	30.40
1134	Kornblau Family Trust	Refund - due to adjustments	103.95
1135	Garwood Robert F	Refund - due to adjustments	12.03
1136	Stewart David E	Refund - due to adjustments	27.19
1137	Barrera Raul R Jr	Refund - due to adjustments	30.40
1138	Woelfel Michael B	Refund - due to adjustments	30.40
1139	Baker Frederick E	Refund - due to adjustments	10.61
1140	Robertson Ian W	Refund - due to adjustments	78.41
1141	ONeill Steven P & Rose	Refund - due to adjustments	30.40
1142	Eisterhold James F & Amy	Refund - due to adjustments	45.60
1143	Dowling Claudia A	Refund - due to adjustments	94.37
1144	Jackson Karen R	Refund - due to adjustments	30.40
1145	Martin Charles C & Phyllis	Refund - due to adjustments	30.40
1146	Dailey Ellen R	Refund - due to adjustments	35.93
1147	Fulop Gyorgy N	Refund - due to adjustments	30.40
1148	Target Store #2389	Refund - due to adjustments	874.89
1149	Bosard Scott & Suzan A	Refund - due to overpayments	8.99
1150	Beahm Clyde W & Ruth	Refund - due to overpayments	11.13
1151	Bob Leared	Tax Assessor/Collector Fee	2,896.76
TOTAL DIS	BURSEMENTS	\$	209,514.93
Remaining	Cash Balance	\$	92,752.90

AllegianceBank

HISTORICAL COLLECTIONS DATA

Year	Collections Month Of 1/2023	Adjustments To Collections 1/2023	Total Tax Collections at 1/31/2023	Total Taxes Receivable at 1/31/2023	Collection Percentage
2021 2021 2021 2021 2019 2018 2017 2016 20114 20113 20110 20008 20007 20008 20007 20005 20000 20000 1999 1999 1999 1999 1999 19	254,296.80 302.47 76.78	719.69- 433.60- 473.35- 103.95-	528,554.30 549,276.26 565,813.08 559,858.60 531,398.39 566,485.36 567,751.32 577,150.48 592,701.33 698,937.26 987,519.33 1,454,093.59 1,522,906.66 1,474,164.14 1,439,191.03 1,280,418.91 1,774,756.21 2,007,456.15 1,898,821.26 1,765,848.46 1,351,231.35 1,272,691.77 1,190,627.58 1,118,809.31 1,064,724.10 1,010,235.99 1,084,794.90 1,157,367.54 1,084,794.90 1,157,367.54 1,158,289.16 970,629.19	44,371.37 4,493.16 1,958.17 2,180.16 1,124.16 793.22 635.05 491.64 337.11 328.81 281.88 566.48 862.60 812.42 794.53 619.95 618.59 688.28 164.64 786.24 170.52 176.40 191.10 199.19 202.86 211.83 219.32 223.73 214.91 212.39 211.68 199.63	92.255 99.189 99.655 99.612 99.789 99.860 99.888 99.943 99.945 99.945 99.9460 99.947 99.9467 99.957 99.952 99.9951 99.9959 99.9988 99.988
	(Percentage o	of collections same	period last year	94.753)

HISTORICAL TAX DATA

Year	Taxable Value	SR/CR	Tax Rate	Adjustments	Reserve for Uncollectibles	Adjusted Levy
2022	753,849,547	05 / 05	.076000	45,800.77		572,925.67
2021	667,192,018	17 / 17	.083000	73,989.26		553,769.42
2020	645,206,856	29 / 29	.088000	75,448.24	10.62	567,771.25
2019	624,487,703	41 / 41	.090000	71,249.51		562,038.76
2018	591,695,143	51 / 51	.090000	36,152.89	3.24	532,522.55
2017	601,697,478	59 / 59	.094300	21,502.73	122.08	567,278.58
2016	591,708,588	63 / 63	.096100	23,831.22	245.70	568,386.37
2015	564,425,627	73 / 73	.102400	50,423.60	329.61	577,642.12
2014	523,529,946	84 / 84	.114000	68,355.55	266.62	596,557.54
2013	474,682,503	63 / 63	.125000	44,328.86	324.17	593,030.14
2012	451,286,318	56 / 56	.155000	40,300.52	274.77	699,219.14
2011	449,659,888	78 / 78	.220000	131,465.45	1,166.21	988,085.81
2010	434,510,941	01/56	.335000	114,475.12	655.83	1,454,956.19
2009	454,980,097	01/51	.335000	132,656.05	464.49	1,523,719.08
2008	440,463,925	02/67	.335000	165,583.65	595.67	1,474,958.67
2007	411,626,399	01/10	.350000	137,381.75	882.02	1,439,810.98
2006	366,374,335	01/82	.350000	186,042.05	1,273.32	1,281,037.50
2005	386,345,294	01/73	.460000	149,733.52	1,744.16	1,775,444.49
2004	358,713,310	01/39	.560000	196,911.56	1,173.77	2,007,620.79
2003	339,570,610	04/35	.560000	257,924.17	1,987.94	1,899,607.50
2002	304,739,010	07/35	.580000	238,424.45	1,467.17	1,766,018.98
2001	284,211,440	16/39	.600000	137,823.36	2,202.30	1,703,066.34
2000	247,644,090	15 / 40	.650000	137,047.67	2,936.99	1,606,750.40
1999	223,008,520	11 / 34	.677500	157,458.98	2,457.95	1,508,460.86
1998	206,110,430	32/32	.690000	111,247.62	3,564.55	1,418,597.54
1997	199,883,920	00/00	.720520	68,339.32	944.39	1,439,259.21
1996	188,360,160	00/00	.746000	99,171.01	387.62	1,404,778.92
1995	177,642,980	00/00	.761000	66,551.99	408.58	1,351,455.08
1994	174,220,060	00/00	.731000	18,255.63	634.49	1,272,906.68
L993	165,026,400	00/00	.722400	1,074.65	1,261.79	1,190,839.97
L992	155,553,340	00/00	.720000	197.21	962.10	1,119,020.99
L991	157,621,010	00/00	.679000	199.63	1,608.93	1,064,923.73
L990	155,659,125	00/00	.650000		1,547.84	1,010,235.99
L989	159,958,894	16/16	.650000	498.61-	952.63	1,038,281.57
1988	155,029,730	18 / 18	.700000	620.55-	306.60	1,084,280.96
L987	155,113,920	00/00	.700000	953.33-	49.21	1,084,794.90
L986	165,338,220	00/00	.700000			1,157,367.54
.985	165,469,880	00/00	.700000			1,158,289.16
L984	138,661,313	00/00	.700000			970,629.19

TAX RATE COMPONENTS

2021 .083000 553,769 2020 .088000 567,771 2018 .090000 562,038 2018 .090000 532,522 2017 .009100 .085200 512,535 2016 .009600 .56,779.47 .085200 512,535 2015 .015900 .89,692.46 .086500 487,949 2014 .027500 .143,906.44 .086500 452,651 2013 .030000 .142,327.23 .095000 450,702 2012 .060000 .270,665.49 .095000 428,553 2011 .125000 .561,412.37 .095000 426,673 2010 .240000 1,042,356.66 .095000 412,599 2009 .240000 1,056,686.79 .095000 432,099 2008 .240000 1,028,436.39 .100000 411,374 2006 .250000 915,026.77 .100000 366,010 2005 .360000 1,389,478.30 .100000 385,966 2004 .400000 1,344,014.82 .160000 <th>Year</th> <th>Debt Service Rate</th> <th>Debt Service Levy</th> <th>Maintenance Rate</th> <th>Maintenance Levy</th>	Year	Debt Service Rate	Debt Service Levy	Maintenance Rate	Maintenance Levy
1992 .690000 1,072,395.08 .030000 46,625. 1991 .649000 1,017,872.63 .030000 47,051. 1990 .620000 963,609.76 .030000 46,626. 1989 .620000 990,360.93 .030000 47,920. 1988 .670000 1,037,811.82 .030000 46,469.	2022 2021 2020 2019 2018 2017 2016 2015 2014 2013 2012 2011 2009 2009 20005 20005 20005 20001 20009 20001 20009 1999 1999 1999	.009100 .009600 .015900 .027500 .030000 .060000 .125000 .240000 .240000 .250000 .360000 .400000 .400000 .610000 .637500 .650000 .650000 .690000 .690000 .690000 .690000 .620000 .620000	54,742.67 56,779.47 89,692.46 143,906.44 142,327.23 270,665.49 561,412.37 1,042,356.66 1,091,619.62 1,056,686.79 1,028,436.39 915,026.77 1,389,478.30 1,434,014.82 1,356,862.47 1,217,944.17 1,447,606.39 1,507,873.39 1,419,400.43 1,356,3636.36 1,336,360.02 1,358,319.30 1,336,367.94 1,213,701.75 1,137,430.20 1,072,395.08 1,072,395.08 1,072,395.08 1,072,395.08 1,072,395.08 1,072,395.08 1,072,395.08 1,072,395.08 1,072,395.08 1,072,395.08 1,072,395.08 1,072,395.08 1,072,395.08	.076000 .083000 .083000 .088000 .090000 .090000 .090000 .085200 .086500 .086500 .095000 .095000 .095000 .095000 .100000 .100000 .100000 .160000 .160000 .160000 .180000 .040000 .040000 .040000 .040000 .040000 .036000 .032400 .032400 .0330000 .030000 .030000	

Notes:

- \$1495.78 REPORTED AS TAXES COLLECTED ON A PRIOR REPORT.
 TRANSFERRED TO REFUND OF ADJUSTMENTS DUE TO CAD
 C/R #41, 17, 5. MULTIPLE ACCOUNTS.
 2019 103.95 2020 473.35
 2021 433.60 2022 484.88
 2022 .39 RENDITION REFUND NOT ISSUED.
- \$ 279.84 OVERPAYMENT REFUND NOT ISSUED.

 TAXPAYER CAN REQUESTA REVERSAL FROM THEIR BANK OR

 CREDIT CARD COMPANY. 0203-000-0004
- \$ 234.81 UNPAID ACCOUNT DUE TO CREDIT CARD REVERSAL. 0407-025-0080

Tax Exemptions:	2022	2021	2020
Homestead	.20000	.20000	.20000
Over 65	40,000	40,000	40,000
Disabled	100,000	100,000	100,000

Last Bond Premium Paid:

Payee	Date of Check	Amount
McDonald & Wessendorff	12/12/2022	400.00
1/24/2023 - 1/24/2024		

Adjustment Summary:	2022	
10/2022	/ ROLL 002	34,690.36
11/2022	/ ROLL 003	7,077.76
12/2022	/ ROLL 004	3,305.04
1/2023	/ ROLL 005	727.61
TOTAL		45,800.77

HARRIS COUNTY M.U.D. #132 Homestead Payment Plans

		Tax	Last Payment	Last Payment	Balance
Account	no.	<u>Year</u>	Amount	<u>Date</u>	<u>Due</u>
*Total	Count 0				
(I) - BLI	Contract	(A) -	- Delinquent	Attorney	Contract

Standard Payment Plans

		Last	Last	
	Tax	Payment	Payment	Balance
Account no.	<u>Year</u>	<u>Amount</u>	<u>Date</u>	<u>Due</u>

*Total Count 0



Myrtle Cruz, Inc.

3401 Louisiana St, STE 400 .Houston, Tx 77002-9552 . (713)759-1368 . fax 759-1264 . email first_last@mcruz.com

<u>HARRIS</u>	co.	MUD	#	<u> 132</u>

Cash Report for Meeting of February 16th, 2023

GENERAL OPERATING FUND (1620P) : CENTRAL BANK 6009166

Previous cash balance, January 19th, 2023	834,327.05
plus: 1150: water & sewer revenue. plus: 2161: customer meter deposits. plus: 4202: inspection fees. plus: 4300: reg wtr auth revenue. plus: 4330: penalties & interest-svc accts. plus: 12/31 interest. plus: 01/18 HC151 LS1 share ck 1537. plus: 01/18 HC151 LS1 share ck 1536. plus: 02/16 Escheat 1054,1076. Total Deposits:	2,630.04 78,566.45
Total Deposits :	212,541.40
less: 01/17 dep ret less: 01/25 dep ret less: 01/31 serv chrg	299.89 638.84 40.00
less checks completed at or after last meeting : 1369 TCEQ; P0038 assessment fy22 RAF0011677 1394 WHCRWA; holding	6,419.58 0.00 220.71
Beginning cash balance, February 16th, 2023	1,039,249.43
less checks to be presented at this meeting: 1397 Tim Stine; 01/19,1/17,1/5,AWBD director fees	1,816.03
6510 AJOB mtg 01/1/ 150.00 6514 payroll taxes 68.85- 6514 withholding 46.00- 6310 AWBD 450.00 6354 AWBD expenses 1,030.88 6310 1/5 meeting 150.00	
1397 TIM Stine; U1/19,1/17,1/5,AWBD director fees	
6310 regular meeting 150.00 6514 payroll taxes 11.48- 1399 Michael Whitaker: 01/19 director fees	
1398 Don House; 01/19 director fees	
6310 regular meeting 150.00 6514 payroll taxes 11.48- 1399 Michael Whitaker: 01/19 director fees	138.52

HARRIS CO. MUD # 132

Cash Report for Meeting of February 16th, 2023 Page: 2	
1404 Inframark LLC; 89521 Oper Jan 2023	13,013.47
1405 Inframark LLC; 1143725 billing operations	56,454.03
1406 Atascocita Joint Operations Board; Jan Sch B & C	38,376.60
1406 Atascocita Joint Operations Board; Jan Sch B & C	47,080.81
1409 Ninyo & Moore; inv 269660 LS1 driveway	1,485.00 4,770.00
1411 C3 Constructors LLC; PayEst3 LS1 Site impr	36,697.50 74,415.00
1413 AWBD; act-23600 205392	750.00 6,500.00 96,836.30 142,193.35
previous cash balance 834,327.05 01/03-01/26 11 receipts 212,541.40 23 current checks < 546,291.46 > other disbursements < 7,619.02 > ending cash balance	492,957.97
TIME DEPOSIT INVESTMENTS: Wallis State Bank; 3/8/22 due 3/8/23 @ .12%	240,600.63 240,000.00 225,340.52 240,000.00 237,000.00

HARRIS CO. MUD # 132

Cash Report for Meeting of February 16th, 2023 Page: 3

6,722,929.89

7,657,853.52 200,000.00 48,017.52 previous investments deposits interest

7,905,871.04 ending investments

GENERAL OPERATING FUNDS AVAILABLE February 16th, 2023 \$8,398,829.01

Operating Budget for Fiscal Year Ending 5/31/2023 Comparison as of 02/16/2023 Recap of Revenues and Expenditures

January 2023

February 16, 2023 report

		Ja	nuary 2023				8 months	
		Cur	rent Period		Annual	Fisca	I Year-to-Date	
	REVENUES	Actual	Budget	Variance	Budget	Actual	Budget	Variance
	Operating Revenue	407,143.77	570,500	(163,356)	4,957,300	3,537,944.08	3,314,000	223,944
	Water Revenue	70,336.17	50,000	20,336	660,000	466,035.32	465,000	1,035
	Sewer Revenue	51,330.46	55,000	(3,670)	660,000	440,638.76	440,000	639
	Surface Water Conversion	78,566.45	74,000	4,566	1,051,300	918,009.43	782,000	136,009
	Shared LS(#1)	2,501.69	6,500	(3,998)	78,000	65,998.94	52,000	13,999
	Penalty & Interest	4,409.00	6,000	(1,591)	72,000	46,548.22	48,000	(1,452)
	Maintenance Taxes	200,000.00	220,000	(20,000)	520,000	275,000.00	280,000	(5,000)
	Strategic Partnership Rev	0.00	159,000	(159,000)	1,916,000	1,325,713.41	1,247,000	78,713
	Miscellaneous	0.00	0	0	0	0.00	0	0
	Non-Operating Revenue	51,051.42	3,000	48,051	156,000	157,598.71	84,000	73,599
	Taps & Inspections	2,630.04	2,500	130	150,000	20,433.47	80,000	(59,567)
	Interest Income	48,421.38	500	47,921	6,000	137,165.24	4,000	133,165
	Miscellaneous	0.00	0	0	0	0.00	0	0
	TOTAL REVENUES	458,195.19	573,500	(115,305)	5,113,300	3,695,542.79	3,398,000	297,543
		Cur	rent Period		Appual T	Fices	I Voor to Date	
	EXPENDITURES	Actual		Variance	Annual		l Year-to-Date	
	LAFENDITORLS	Actual	Budget	variance	Budget	Actual	Budget	Variance
	Operating	148,226.17	280,730	132,504	3,551,667	2,577,676.28	2,418,847	(158,829)
	District Management	4,568.47	4,260	(308)	69,147	59,162.97	63,387	4,224
	District Consultants	32,695.34	27,000	(5,695)	350,000	327,540.01	242,000	(85,540)
	District Operations	110,962.36	249,470	138,508	3,132,520	2,190,973.30	2,113,460	(77,513)
•	Non-Operating	404,745.58	279,000	(125,746)	3,099,500	1,264,494.70	1,963,500	699,005
	TOTAL EXPENDITURES	552,971.75	559,730	6,758	6,651,167	3,842,170.98	4,382,347	540,176
	SURPLUS OR (DEFICIT)	(94,776.56)	13,770	(108,547)	(1,537,867)	(146,628.19)	(984,347)	837,719
	Net Operating Income	258,917.60	289,770	(30,852)	1,405,633	960,267.80	895,153	65,115
	Net Non-Operating Income	(353,694.16)	(276,000)		(2,943,500)	(1,106,895.99)	(1,879,500)	772,604
			0	indicates an unfa	vorable variance			
	Beginning Balance	8,492,180.57				8,550,737.56		
•	Net Surplus or (Deficit)	(94,776.56)						
						(146,628.19)		
	Deposits Received	1,425.00				25,825.00		
	Deposits Refunded	0.00				(15,871.00)		
	Prior mo corr to wtr rev	0.00			-	(40,248.36)		
	Ending Balance	8,398,829.01				8,398,829.01		
	Cook Depart Dalares	0.000.000	0.00	0.00				
	Cash Report Balance	8,398,829.01						
	Customer Deposits	213,137.84					0.00	OR
	Operating Reserve	2,000,000.00					8,398,829.01	OP .
	Capital Projects Reserve	4,000,000.00					8,398,829.01	
	Debt Service Reserve	0.00						
	Net Funds Available	2,185,691.17						

Operating Budget for Fiscal Year Ending 5/31/2023 Comparison as of 02/16/2023 Breakout of Expenditures

						8 months	
	Cı	ırrent Period		Annual		Fiscal `	Year-to-Dat∈
	Actual	Budget	Variance	Budget	Actual	Budget	Variance
EXPENDITURES							
DISTRICT MANAGEMENT	4,568.47	4,260.00	(308)	69,147	59,162.97	63,387	4,224
Director Fees	1,950.00	1,500.00	(450)	13,050	8,700.00	9,300	600
Payroll Tax	-215.20	-240.00	(25)	397	715.30	(113)	(828)
Election Expense Travel Expenses/Registration	0.00 2,083.67	0.00 3,000.00	0	0 10,000	0.00	0	0
Membership Dues	750.00	0.00	916 (750)	700	4,133.67 750.00	8,500 700	4,366
Insurance & Bonds	0.00	0.00	(730)	45,000	44,864.00	45,000	(50) 136
mediano di Berido	0.00	0.00	v	10,000	11,001.00	40,000	150
DISTRICT CONSULTANTS	32,695.34	27,000.00	(5,695)	350,000	327,540.01	242,000	(85,540)
Legal Fees	13,610.24	6,500.00	(7,110)	78,000	132,530.96	52,000	(80,531)
Auditing Fees	0.00	0.00	0	18,000	18,500.00	18,000	(500)
Engineering - General	5,378.86	7,000.00	1,621	92,000	62,482.94	64,000	1,517
Accounting Fees	2,600.00	2,000.00	(600)	24,000	18,707.50	16,000	(2,708)
Operator	11,106.24	11,500.00	394	138,000	95,318.61	92,000.00	(3,319)
Operator Fees - General	11,106.24	11,500.00	394	138,000	95,318.61	92,000	(3,319)
Operator Fees - Special	0.00	0.00	0	0	0.00	0	0
DISTRICT OPERATIONS	110,962.36	249,470.00	138,508	3,132,520	2,190,973.30	2,113,460	(77 512)
Repairs and Maintenance	51,992.33	85,000.00	33,008	1,020,000	611,016.45	680,000	(77,513) 68,984
R&M - Water Plant	12,135.81	15,000.00	2,864	180,000	98,341.63	120,000	21,658
R&M - Water Distribution	15,290.96	40,000.00	24,709	480,000	351,232.06	320,000	(31,232)
R&M - Wastewater Collection	24,565.56	25,000.00	434	300,000	161,442.76	200,000	38,557
R&M - Storm Water Collection	0.00	5,000.00	5,000	60,000	0.00	40,000	40,000
R&M - General	0.00	0.00	0	0	0.00	0	0
Atascocita Central Plant	38,376.60	38,670.00	293	409,040	259,627.67	254,360	(5,268)
Purchased Sewer Service "B"	20,675.91	20,676.00	0	248,111	165,407.28	165,408	1
Purchased Sewer Service "C"	17,700.69	17,994.00	293	215,929	145,612.23	143,952	(1,660)
Major Repairs / Adjustments R&M - Shared Lift Stations **	0.00	0.00	0	-55,000	-51,391.84	(55,000)	(3,608)
Laboratory Fees	0.00 374.00	3,100.00 600.00	3,100	37,200	12,304.21	24,800	12,496
Chemicals	3,820.58	3,500.00	226	7,200 42,000	5,439.50 47,347.46	4,800	(640)
Permits & Assessments	6,419.58	6,400.00	(321) (20)	13,400	13,727.93	28,000 13,400	(19,347)
WHCRWA	0.00	92,000.00	92,000	1,350,000	1,059,002.90	937,000	(328) (122,003)
Utilities	220.71	9,700.00	9,479	124,400	87,776.15	85,600	(2,176)
Office Expense, Postage	2,318.56	4,000.00	1,681	50,500	32,807.03	33,500	693
District Communications	0.00	0.00	0	780	0.00	0	0
Drainage Channel Maint(Stuckey's)	7,440.00	6,500.00	(940)	78,000	54,774.00	52,000	(2,774)
Miscellaneous	0.00	0.00	0	0	7,150.00	0	(7,150)
NON ODERATING	404 745 50	070 000					
NON-OPERATING Cost of Taps and Inspections	404,745.58 146.48	279,000 1,500,00	(125,746)	3,099,500	1,264,495	1,963,500	965,479
Major Projects	362,897.15	250,000.00	1,354 (112,897)	58,000 2,661,000	9,481.01 953,625.54	32,000	22,519
Waterline Replacement Ph. 2	0.00	0.00	(112,097)	190,000	198,848.44	1,661,000 190,000	973,848 (8,848)
Waterline Replacement Ph. 3	148,693.35	250,000.00	101,307	2,050,000	148,693.35	1,050,000	901,307
Kings River Drainage Improvements	0.00	0.00	0	40,000	62,004.00	40,000	(22,004)
San. Swr. Repair (Pine Green Lane)	0.00	0.00	0	120,000	0.00	120,000	120,000
Point Hole 2 Drainage Channel Repair	101,606.30	0.00	(101,606)	85,000	101,606.30	85,000	(16,606)
Lift Station No. 1 Driveway	38,182.50	0.00	(38, 183)	45,000	164,851.75	45,000	(119,852)
Lift Station Nos. 2 & 3 Rehab	0.00	0.00	0	0	103,886.87	0	(103,887)
Water Plant Rehabilitation	0.00	0.00	0	0	0.00	0	0
FM 1960 Utility Relocation	0.00	0.00	0	0	32,824.83	0	(32,825)
Smart Meters Point Holes 8 and 9 Drain, Imp	74,415.00	0.00	(74,415)	131,000	140,910.00	131,000	(9,910)
Engineering on Major Projects	0.00 41,701.95	0.00 27,500.00	0	0 380,500	0 301,388.15	0	0
Waterline Replacement Ph. 2	0.00	0.00	<i>(14,202)</i> 0	360,500	1,500.00	270,500 0	(30,888)
Waterline Replacement Ph. 3	9,161.60	7,500.00	(1,662)	77,500	17,030.66	47,500	(1,500)
Waterline Replacement Ph. 4	13,500.00	20,000.00	6,500	230,000	166,110.00	150,000	30,469 (16,110)
Kings River Drainage Improvements	0.00	0.00	0	11,000	22,699.59	11,000	(11,700)
San. Swr. Repair (Pine Green Lane)	4,036.53	0.00	(4,037)	25,000	22,282.78	25,000	2,717
Point Hole 2 Drainage Channel Repair	8,252.17	0.00	(8,252)	17,000	38,310.68	17,000	(21,311)
Lift Station No. 1 Driveway	3,214.25	0.00	(3,214)	20,000	29,917.04	20,000	(9,917)
Lift Station Nos. 2 & 3 Rehab	0.00	0.00	0	0	0.00	0	0
Water Plant Rehabilitation	0.00	0.00	0	0	0.00	0	0
FM 1960 Utility Relocation	3,537.40	0.00	(3,537)	0	3,537.40	0	(3,537)
Legal-FM 1960 Utility Reloc	0.00	0.00	0	0	0.00	0	0
TOTAL EXPENDITURES	552,971.75	559,730.00	£ 550	6,651,167	3,842,170.98	4 200 047	
/ the barks built will Ultime	002,311.13	- E _	6,758	0,001,707	3,044,170.88	4,382,347	806,649
		h					

HARRIS COUNTY M.U.D. # 132 Total Actuals for year end 5/31/2023 Recap of Revenues and Expenditures

Cash Report Balance Customer Deposits On File Operating Reserve Capital Projects Reserve Debt Service Reserve Net Funds Available	Beginning Balance SURPLUS OR (DEFICIT) Deposits Received Deposits Refunded TxDOT Reimbursement Prior mo corr to wtr rev Ending Cash Report Balance	Taps & Inspections Interest Income Miscellaneous TOTAL REVENUES TOTAL EXPENDITURES	Operating Revenue Water Revenue Sewer Revenue Surface Water Conversion Shared Lift Station (#1) Penalty & Interest Maintenance Taxes Strategic Partnership Rev Miscellaneous Non-Operating Revenue
8,556,513 213,707 2,000,000 4,000,000 0 2,342,806	8,575,752 20,975 1,310 (1,275) 0 (40,248) 8,556,513	2,641 10,639 0 406,793 385,818	Actuals June 393,512 38,736 55,530 105,353 0 6,667 0 187,228 0 13,280
8,380,180 213,162 2,000,000 4,000,000 0 2,167,018	8,556,513 (178,821) 2,488 0 0 0 8,380,180	2,925 583.18 0 527,386 706,207	Actuals July 523,877 107,207 59,981 155,129 11,529 6,255 20,000 163,777 0
8,426,642 214,801 2,000,000 4,000,000 0 2,211,841	8,380,180 43,948 3,475 (961) 0 0 8,426,642	2,407 10,015 0 0 447,056 403,108	Actuals August 434,634 69,030 56,502 135,376 612 8,053 0 165,060 0 12,422
8,297,955 214,801 2,000,000 4,000,000 0 2,083,153	8,426,642 (142,405) 13,717 0 0 0 8,297,955	2,380 12,220 0 426,743 569,148	Actuals September 412,142 51,062 52,674 107,760 10,436 5,119 0 185,092 0 14,600
8,582,820 223,758 2,000,000 4,000,000 0 2,359,062	8,297,955 284,270 1,070 (475) 0 0 8,582,820	2,595 13,362 0 467,789 183,518	Actuals October 451,832 81,189 60,951 124,842 8,858 3,955 15,000 157,038 0
8,472,005 211,788 2,000,000 4,000,000 0 2,260,217	8,582,820 -98,855 865 (12,825) 0 0 8,472,005	2,307 17,930 0 337,028 435,883	Actuals November 316,792 (34,014) 52,588 115,332 32,063 4,040 0 146,782 0 20,236
8,492,181 212,108 2,000,000 4,000,000 0 2,280,073	8,472,005 19,036 1,475 (335) 0 0 8,492,181	2,548 23,995 0 624,554 605,518	Actuals December 598,011 82,489 51,082 95,651 0 8,051 40,000 320,738 0 26,543
8,398,829 213,138 2,000,000 4,000,000 0 2,185,692	8,492,181 (94,777) 1,425 0 0 0 8,398,829	2,630 48,421 0 458,195 552,972	Actuals January 407,144 70,336 51,330 78,566 2,502 4,409 200,000 0 0 51,051
8,398,829 227,085 2,000,000 4,000,000 0 2,171,744	8,398,829 0 0 0 0 0 0 0 8,398,829	00 000	Actuals February 0 0 0 0 0 0 0 0 0 0 0 0 0 0 0 0 0 0 0
8,398,829 227,085 2,000,000 4,000,000 0 2,171,744	8,398,829 0 0 0 0 0 0 8,398,829	00 000	Actuals March 0 0 0 0 0 0 0 0 0 0 0 0 0 0 0 0 0 0 0
8,398,829 227,085 2,000,000 4,000,000 0 2,171,744	8,398,829 0 0 0 0 0 0 0 8,398,829	00 000	Actuals April 0 0 0 0 0 0 0 0 0 0 0 0 0 0 0 0 0 0 0
8,398,829 227,085 2,000,000 4,000,000 0 2,171,744	8,398,829 0 0 0 0 0 0 0 0 0 0 0 0	0 0 0	Forecast May 0 0 0 0 0 0 0 0 0 0 0 0 0 0 0 0 0 0 0
8,398,829 227,085 2,000,000 4,000,000 0 2,171,744	8,575,752 (146,628) 25,825 (15,871) 0 -40,248 8,398,829	20,433 137,165 0 1 3,6 % ,543 3,842,171	Total Actuals 3,537,944 466,035 440,639 918,009 65,999 46,548 275,000 1,325,713 0

EXPENDITURES DISTRICT MANAGEMENT	Actuals June 1.083	Actuals July 1.556	Actuals August 658	Actuals September 2.029	Actuals October	Actuals November	Actuals December	Actuals January 4,568	Actuals February	Actuals March	Actuals April	Forecast May 0
Director Fees Payroll Tax	600 483	900 (104)	750 (92)	1,800 229	900 (104)	1,050 (80)	750 598	1,950 (215)	00	0 0	00	
Election Expense	0	0	0,	0	0	0	0	0,	0	0	0	
Travel Expenses/Registration	0	760	0	0	430	860	0	2,084	0	0	0	
Membership Dues	0	0	0	0	0	0	0	750	0	0	0	
Insurance & Bonds	0	0	0	0	0	44,864	0	0	0	0	0	
DISTRICT CONSULTANTS	56,607	67,250	34,198	39,824	33,801	29,901	33,263	32,695	0	0	0	ĺ
Legal Fees	33,759	31,707	11,344	14,439	8,083	8,215	11,374	13,610	0	0	0	
Auditing Fees	0	14,500	0	4,000	0	0	0	0	0	0	0	
Engineering Fees	7,818	7,143	8,817	7,455	10,837	7,885		5,379	0	0	0	
Accounting Fees	2,000	2,070	2,038	2,000	2,700	2,000	3,300	2,600	0	0	0	
Operator	13,029	11,830	12,000	11,930	12,181	11,801	_	11,106	0	0	0	
Operator Fees - General	13,029	11,830	12,000	11,930	12,181	11,801	11,441	11,106	0	0	0	
Operator Fees - Special	0	0	0	0	0	0	0	0	0	0	0	
DISTRICT OPERATIONS	310,731	325,557	329,381	427,345	70,591	263,175	353,229	110,962	0	0	0	
Repairs and Maintenance	98,448	65,033	95,543	93,753	76,489	42,959	86,799	51,992	0	0	0	
R&M - Water Plant	15,176	6,272	16,231	17,958	6,937	7,608	16,025	12,136	0	0	0	
R&M - Water Distribution	58,263	39,818	64,457	54,555	55,735	14,508	48,605	15,291	0	0	0	
R&M - Wastewater Collection	25,008	18,943	14,856	21,241	13,817	20,843	22,170	24,566	0	0	0	
R&M - Storm Water Collection	0	0	0	0	0	0	0	0	0	0	0	
R&M - General	0	0	0	0	0	0		0	0	0	0	
Atascocita Central Plant	38,962	40,422	38,356	38,408	(12,654)	38,570		38,377	0	0	0	
Purchased Sewer Service "B"	20,676	20,676	20,676	20,676	20,676	20,676	20,676	20,676	0	0	0	
Purchased Sewer Service "C"	18,287	19,746	17,680	17,732	18,062	17,894		17,701	0	0	0	
Major Repairs / Adjustments	0	0	0	0	(51,392)	0	0	0	0	0	0	
Shared Lift Stations Operations	0	8,567	0	3,737	0	0	0	0	0	0	0	
Laboratory Fees	489	1,597	779	691	0	374	1,136	374	0	0	0	
Chemicals	3,385	15,054	5,562	4,102	2,661	7,629	5,134	3,821	0	0	0	
Permits & Assessments	0	0	0	0	0	7,308	0	6,420	0	0	0	
WHCRWA	129,182	170,267	158,601	258,556	0	149,410	192,988	0	0	0	0	
Utilities	10,660	10,584	23,051	10,938	216	11,629	20,478	221	0	0	0	
Office Expense, Postage	5,432	3,859	5,191	4,230	3,880	3,681	4,216	2,319	0	0	0	
District Communications	0	0		>		0	0	0	0	>	•	
Drainage Channel Maintenenace	24,174	10,175	0	•	0					•	o č	
			0 2,300	8,255	00	1,615	815	7,440	0	0	000	

HARRIS COUNTY M.U.D. # 132
Total Actuals for year end 5/31/2023
Breakout of Expenditures

,	>	>	>	##3 073	202 240	425 003	100	ECO 440	103 100	706 307		TOTAL EVERNINITHEES
	0	0	0	0	0	0	0	0	0	0	0	Legal-FM 1960 Utility Reloc
	0	0	0	3,537	0	0	0	0	0	0	0	FM 1960 Utility Relocation
	0	0	0	0	0	0	0	0	0	0	0	Water Plant Rehabilitation
	0	0	0	0	0	0	0	0	0	0	0	Lift Station Nos. 2 & 3 Rehab
	0	0	0	3,214	3,018	2,679	3,088	8,635	3,847	2,915	2,521	Lift Station No. 1 Driveway
	0	0	0	8,252	9,395	5,863	1,284	4,634	2,083	6,059	741	Point Hole 2 Drainage Channel Re
	0	0	0	4,037	1,976	0	5,494	0	3,081	3,418	4,278	San. Swr. Repair (Pine Green Lar
	0	0	0	0	2,241	2,446	4,158	5,935	3,359	1,702	2,859	Kings River Drainage Improvemen
	0	0	0	13,500	33,750	20,360	28,000	46,750	23,750	0	0	Waterline Replacement Ph. 4
	. 0	0	0	9,162	4,869	1,500	0	1,500	0	0	0	Waterline Replacement Ph. 3
	. 0	0	0	0	0	0	0	0	1,500	0	0	Waterline Replacement Ph. 2
	0	0	0	41,702	55,248	32,849	42,024	67,453	37,620	14,093	10,398	Engineering on Major Projects
	0	0	0	0	0	0	0	0	0	0	0	Point Holes 8 and 9 Drain. Imp
	0	0	0	74,415	66,495	0	0	0	0	0	0	Smart Meters
	0	0	0	0	0	0	32,825	0	0	0	0	FM 1960 Utility Relocation
	0	0	0	0	0	0	0	0	0	0	0	Water Plant Rehabilitation
	0	0	0	0	0	0	0	0	0	103,887	0	Lift Station Nos. 2 & 3 Rehab
	0	0	0	38,183	94,013	0	2,271	30,385	0	0	0	Lift Station No. 1 Driveway
	c	0	0	101,606	0	0	0	0	0	0	0	Point Hole 2 Drainage Channel Ro
	. 0	0	0	0	0	0	0	0	0	0	0	San. Swr. Repair (Pine Green Lar
	. 0	0	0	0	0	62,004	0	0	0	0	0	Kings River Drainage Improveme
	0	0	0	148,693	0	0	0	0	0	0	0	Waterline Replacement Ph. 3
	0	0	0	0	0	0	0	0	0	193,769	5,080	Waterline Replacement Ph. 2
			0	362,897	160,508	62,004	35,096	30,385	0	297,655	5,080	Major Projects
	0	0	0	146	1,921	1,260	780	2,110	1,250	95	1,919	Cost of Taps and Inspections
	0	0	0	404,746	217,677	96,113	77,900	99,949	38,870	311,844	17,397	NON-OPERATING
May	April	March	February	January	December	November	October	September	August	July	June	EXPENDITURES
Forecast	Actuals	Actuals	Actuals	Actuals	Actuals	Actuals	Actuals	Actuals	Actuals	Actuals	Actuals	

HC MUD 132 - City of Houston SPA Revenue

2013-2014	\$1,474,848.66
2014-2015	\$1,371,303.15
2015-2016	\$1,662,643.30
2016-2017	\$1,689,937.27
2017-2018	\$1,789,328.31
2018-2019	\$1,744,214.82

2019-2020				2020-2021			
Report date	Chck date	SPA date	<u>Amount</u>	Report date	Chck date	SPA date	<u>Amount</u>
7/18/2019	6/7/19	Mar 2019	152,017.84	7/16/2020	7/10/20	Mar 2020	147,691.11
8/15/2019	7/15/19	Apr 2019	139,490.52	8/20/2020	7/10/20	Apr 2020	122,005.57
9/19/2019	8/8/19	May 2019	138,741.56	9/17/2020	8/7/20	May 2020	148,029.99
10/17/2019	9/16/19	June 2019	161,104.01	10/15/2020	9/10/20	Jun 2020	169,937.67
11/21/2019	10/10/19	July 2019	136,418.68	11/19/2020	10/14/20	Jul 2020	138,251.12
12/19/2019	11/13/19	Aug 2019	133,792.89	12/17/2020	11/6/20	Aug 2020	138,697.72
1/16/2020	12/6/19	Sep 2019	155,461.86	1/21/2021	12/7/20	Sept 2020	164,238.83
2/20/2020	1/13/20	Oct 2019	137,557.60	2/18/2021	1/8/21	Oct 2020	141,481.17
3/19/2020	2/7/20	Nov 2019	149,539.09	3/18/2021	2/5/21	Nov 2020	147,791.40
4/16/2020	3/7/20	Dec 2019	205,115.59	4/15/2021	3/5/21	Dec 2020	205,706.02
5/21/2020	4/14/20	Jan 2020	125,736.55	5/20/2021	4/8/21	Jan 2021	130,554.68
6/18/2020	5/8/20	Feb 2020	113,811.76	6/16/2021	5/7/21	Feb 2021	128,503.35
	Total		\$1,748,787.95		Total		\$1,782,888.63

2021-2022				2022-2023			
Report date	Chck date	SPA date	<u>Amount</u>	Report date	Chck date	SPA date	<u>Amount</u>
7/15/2021	6/8/21	Mar 2021	211,645.44	7/21/2022	6/21/22	Mar 2022	187,227.61
8/19/2021	7/12/21	Apr 2021	149,631.07	8/18/2022	7/25/22	Apr 2022	163,776.77
9/16/2021	8/9/21	May 2021-	165,594.24	9/15/2022	8/16/22	May 2022	165,059.90
10/21/2021	9/9/21	Jun 2021	192,436.73	10/20/2022	9/20/22	Jun 2022	185,091.56
11/18/2021	10/11/21	Jul 2021	158,767.15	11/17/2022	10/17/22	Jul 2022	157,038.12
12/16/2021	11/3/21	Aug 2021	154,121.05	12/15/2022	11/21/22	Aug 2022	146,781.64
1/20/2022	12/9/21	Sept 2021	185,353.35	1/19/2023	12/21/22	Sep 2022	174,062.53
2/17/2022	1/7/22	Oct 2021	146,207.46	1/19/2023	1/13/23	Oct 2022	146,675.28
3/17/2022	2/9/22	Nov 2021	169,434.08				
3/17/2022	3/8/22	Dec 2021	223,561.46				
4/21/2022	4/7/22	Jan 2022	136,107.46				
6/16/2022	5/27/22	Feb 2022	140,032.35				
	Total		\$2,032,891.84		Total		\$1,325,713.41

Total Collected \$16,622,557.34



Water District Bookkeeping

2/16/2023

Billing JANUARY 2023

HARRIS COUNTY MUNICIPAL UTILITY DISTRICT # 132

PRORATA SHARE OF COSTS FOR 8411 FM 1960 E LIFT STATION #1

Billing for invoices pa	aid through cash reports for:	HC #132	HC #151	HC #153	Total	
JANUARY 2023						•
End of Fiscal Year 5	/31/23	2,058	380	1,292	3,729	Connections
		55.18%	10.18%	34.64%	100.00%	
	<u>UTILITIES</u>	•				CK#
	Hudson Energy @8411 FM1960E	0.00	0.00	0.00	0.00	
	Hudson Energy @8411 FM1960E	0.00	0.00	0.00	0.00	
12/22-1/25/23	CenterPoint @8411 FM1960E 6989363-4	14.42	2.66	9.05	26.13	1395
	*CenterPoint @8411 FM1960E 6989363-4	0.00	0.00	0.00	0.00	
	<u>OPERATIONS</u>					
JAN	Repairs and Maintenance LS1/ST	11,244.67	2,074.50	7,058.99	20,378.16	1405
	Repairs and Maintenance LS1/ST	0.00	0.00	0.00	0.00	
	Mowing LS1 Stuckeys inv	0.00	0.00	0.00	0.00	
	LIFT STATION 1 SITE IMPR PROJECT					
4-Oct	Ninyo & Moore	819.42	151.17	514.40	1,485.00	1409
PayEst3	C3 Constructors	20,249.68	3,735.81	12,712.01	36,697.50	1411
1230128	BGE Inc - Engineering	1,773.62	327.21	1,113.42	3,214.25	1407
		0.00	0.00	0.00	0.00	
	CURRENT BALANCE DUE	34,101.81	6,291.35	21,407.88	61,801.04	•
	PRIOR BALANCE DUE	-	0.00	0.00		=
ase of	TOTAL BALANCE DUE		6,291.35	21,407.88		

Please make your check payable to: Harris County MUD #132 c/o Myrtle Cruz, Inc 3401 Louisiana Street Ste 400 Houston, TX 77002-9552

If you have any questions, please don't hesitate to call or email: Karrie Kay, bookkeeper for the district 713-759-1368 x125 karrie kay@mcruz.com

HC MUD 132 TexStar Logic Rate Sheet

LOGIC.ORG							
Report date	Rate	Net.Asset.Value.	<u>Interest</u>	<u>Deposits</u>	<u>Withdrawals</u>	Account Balance	Market Balance
2016 AVG/Total	0.6951	1.000280	\$0.00	\$2,157,027.62	-\$377,981.89	\$1,779,045.73	\$1,779,492.27
2017 AVG/Total	1.1643	1.020593	\$0.00	\$1,544,156.21	\$0.00	\$3,323,201.94	\$3,908,750.12
2018 AVG/Total	2.0575	1.275583	\$0.00	\$2,303,394.52	\$0.00	\$5,626,596.46	\$7,314,575.40
2019 AVG/Total	2.3387	1.150061	\$0.00	\$1,149,687.06	\$1,546,381.64	\$8,322,665.16	\$8,323,214.46
2020 AVG/Total	0.7475	1.000779	\$0.00	\$569,625.62	-\$2,524,678.87	\$6,367,611.91	\$6,369,719.59
2021 AVG/Total	0.0570	1.000075	\$0.00	\$3,883.21	-\$1,260,000.00	\$5,111,495.12	\$5,111,878.48
Current Year							
1/31/2022	0.0875	0.999688	\$341.14	\$460,720,00	\$0.00	\$5,572,556,26	\$5,570,817,62
2/28/2022	0.1080	0.999131	\$406.84	\$190,000.00	-\$225,000.00	\$5,537,963,10	\$5,533,150.61
3/31/2022	0.2493	0.999587	\$469.84	\$25,000.00	\$0.00	\$5,563,432.94	\$5,561,135.24
4/30/2022	0.4195	0.999481	\$1,183.01	\$10,000.00	\$0.00	\$5,574,615.95	\$5,571,722.72
5/31/2022	0.8113	0.999515	\$1,920.16	\$0.00	\$0.00	\$5,576,536.11	\$5,573,831.49
6/30/2022	1.1797	0.999335	\$9,253.35	\$242,653.94	\$0.00	\$5,828,443.40	\$5,824,567.49
7/31/2022	1.6538	0.999566	\$0.00	\$20,000.00	\$0.00	\$5,848,443.40	\$5,845,905.18
8/31/2022	2.1619	0.999736	\$8,094.63	\$250,606.96	\$0.00	\$6,107,144.99	\$6,105,532.70
9/30/2022	2.4756	0.999660	\$10,842.47	\$0.00	\$0.00	\$6,117,987.46	\$6,115,907.34
10/31/2022	3.1167	0.999686	\$12,448.75	\$15,000.00	\$0.00	\$6,145,436.21	\$6,143,506.54
11/20/2022	3.9291	1.000007	\$16,227.56	\$0.00	\$0.00	\$6,161,663.77	\$6,161,706.90
12/31/2022	4.3336	0.999948	\$19,884.89	\$293,363,71	\$0.00	\$6,474,912.37	\$6,474,575.67
1/31/2023	4.5538	1.000115	\$48,017.52	\$200,000.00	\$0.00	\$6,722,929.89	\$6,723,703.03

INVESTMENT REPORT, AUTHORIZATION AND REVIEW

Myrtle Cruz, Inc. \text{investxls version 2.4}	Signatures.	Review.		Compliance Statement.	total investments		OA Allegiance Bank	OA Independent Bank	OA Independent Bank	OA Lone Star Capital Bank	OA Wallis State Bank	OA Bank of Brenham	OA Veritex Bank	fund	Certificates of Deposits		•	OP Logic (TexStar)	fund	Investment Pools	Harris County MUD #132 AAAm	Report for
Investment Officer Mary Jarmon - Re		This report and thereto as dete	in the District's	The investmen	4.2597%	2.6674%	0.45%	4.25%	0.10%	4.55%	0.12%	2.50%	3.10%				4.5538%	4.5538%		Rate		
(please sign and properties) (please sign and		the District's Inve	Investment Policy	ts (reported on ab	8,148,991.73	1,674,079.36	247,297.10	240,000.00	240,841.11	240,000.00	240,600.63	225,340.52	240,000.00	Value	Purchase		6,474,912.37	6,474,912.37	Book	Beginr	Prepared for the	;
[raining Date:		estment Policy a ard to be neces	and the Public	ove) for the Pe	365	365	365	365	365	365	365	365	365	Days	Term in	,		0:99995	N.A.V.	Beginning Value for Period	reporting per	, 4
(please sign & date) : 10/20/21		are submitted to the sary and prudent fo	in the District's Investment Policy and the Public Funds Investment Act	The investments (reported on above) for the Period are in compliance with the	7,914,861.08	1,440,285.40	248,388.59	0.00	241,078.65	240,149.59	240,837.14	227,100.03	242,731.40	for Period	Begin Value		6,474,575.67	6,474,575.67	Market	Period	Prepared for the reporting period ("Period") from	
- -	ı	This report and the District's Investment Policy are submitted to the Board for its review and to make a thereto as determined by the Board to be necessary and prudent for the management of District funds.	[Act.		2,840.04	2,840.04	42.68	729.16	3.30	930.03	24.52	478.46	631.89	this period	Interest accrued		0.00	0.00	Market Value	Gain (Loss) to	ä	
Bookkeeper (Myrtle Cruź, Inc. Karrie Kay	Amri	This report and the District's Investment Policy are submitted to the Board for its review and to make any changes thereto as determined by the Board to be necessary and prudent for the management of District funds.		investment strategy expressed	(1,495.71)	(249,513.23)	(248,431.28)	240,000.00	(241,081.95)	0.00	0.00	0.00	0.00	(Withdrawals)	Deposits or.		248,017.52	248,017.52	(Withdrawals)	Deposits or	1/1/2023	
Cruz, Inc	And	ges			7,916,542.11	1,193,612.22	0.00	240,729.16	0.00	241,079.62	240,861.67	227,578.49	243,363.29	for Period	Ending Value		6,722,929.89	6,722,929.89	Book	Endir	to	
					wam:		1/8/2022	1/6/2023	1/6/2022	12/27/2022	3/8/2022	9/9/2022	8/20/2022	Purchase	Date of			1.000115	N.A.V.	Ending Value for Period	1/31/2023	
			_	-12-	35	226	1/8/2023	1/6/2024	1/6/2023	12/27/2023	3/8/2023	9/9/2023	8/20/2023	Maturity	Date of		6,723,703.03	6,723,703.03	Market	riod		





Harris County MUD 132
Operations Report for the month of
January
2/16/2023

Allen Jenkins Senior Account Manager

Executive Summary

Previous Meeting Action Item Status

Item	Location	Description	Status
Water leak post cards			Completed

Current Items Requiring Board Approval

Request	Location	Description	Est. Cost

Compliance Summary

- Water Distribution -- Monthly Bacteriological Samples were taken throughout the district. All came back compliant (no coliform found; no E. coli found).
- Current Annual Avg. CL2 Res. = 2.30 Mg/l
- Wastewater Collection compliant

Operations Summary:

- Potable Water Production
- Total water Billed for the month 20,045,000
- Total water Pumped for the month 20,732,000
- Accountability 98%
- Eye on Water users = 336 / 18% 19 users signed up in February
- Potable Water Distribution
- Completed Valve survey for section # 2 of water line replacement
- Repaired 2 water line breaks in the district
- Performed 1 Level & Sod in the district

- Replaced the PO4 pump At WP # 2
- Investigated the well at WP # 1 tripping
- Sanitary Sewer Collection
- Performed the monthly wet well cleaning at LS # 1
- Ordered degreaser to put throughout the district
- Builder Services / Inspection
- Customer Care
- Delinquent letters mailed 118 on 1/9
- Delinquent Tags Hung 76 on 1/18
- Disconnects for non-Payment 14 on 1/30
- There are no accounts for Consideration to write offs this month.
- There are no accounts for Consideration to send to Collections this month.



OPERATIONS EXPENSES:			January 2023	8 MONTHS YTD				
BASIC OPERATIONS			\$10,970.00	\$92,090.50				
POSTAGE, MAILING, COPIES, ETC.			2,043.47	30,631.53				
WATER TAPS NO.								
SEWER TAPS NO.	0.00	1,575.00 50.00						
WATER PLANT MAINTENANCE	16,330.40	146,063.10						
WATER LINE MAINTENANCE			15,290.96	358,088.57				
SEWER LINE MAINTENANCE/DRAIN	NAGE DITCH		3,405.86	57,730.32				
TEMPORARY METER			0.00	0.00				
BUILDER LOT INSPECTION			0.00	0.00				
LIFT STATION MAINTENANCE			21,306.18	109,662.46				
ADMINISTRATIVE			120.64	2,902.66				
CREDIT MEMO			0.00	0.00				
TOTAL AMOUNT INVOICED			\$69,467.51	\$798,794.14				
MAINTENANCE COSTS FOR LIFT S	TATION NUMBER 1	1	\$20,378.16	\$92,050.73				
		<u> </u>	+,	+,				
BUILDER DAMAGES	CURRENT	30-60 DAYS	60-90 DAYS	OVER 90 DY				
	^	*		*				
A-1 NDT OILFIELD SERVICES	\$0.00	\$0.00	\$0.00	\$4,139.37				
AMERICAN UTILITY COMPANY	\$0.00	\$0.00	\$0.00	\$3,593.23				
JOSLIN CONSTRUCTION	\$0.00	\$0.00	\$0.00	\$1,452.32				
OSCAR GUZMAN	\$0.00	\$0.00	\$0.00	\$1,793.02				
STORM-TEK	\$0.00	\$0.00	\$0.00	\$16,677.51				
TACHUS	\$0.00	\$0.00	\$0.00	\$103.28				
TETRA TECH	\$0.00	\$0.00	\$14,628.74	\$5,607.32				
TAP ACTIVITES								
WATER TAP FEES	0 RESIDENTIAL, 0	COMMERCIAL	\$0.00	\$3,000.00				
SEWER TAP FEES	0 RESIDENTIAL, 0		0.00	\$300.00				
OTHER FEES/TEMP MTR	0 RESIDENTIAL, 0	COMMERCIAL	0.00	\$1,670.00				
ASSESSMENT FEES/BUILDER DEP	OSIT		0.00	\$2,000.00				
ENDING NUMBER OF WATER CON	NECTIONS RESIDE	ENTIAL		1744				
ENDING NUMBER OF WATER CON		207						
ENDING NUMBER OF SEWER CON	NECTIONS			1860				
WATER BILL RECEIVABLES								
30 DAY				\$8,748.44				
60 DAY				3,902.71				
90 DAY				11,307.32				

WATER PLANT OPERATIONS:

	BEGINNING	ENDING	GALLONS	GALLONS
TOTAL WATER PUMPED	12/30/2022	1/27/2023	20,732,000	268,560,000
AMOUNT FLUSHED & WATER BREA	KS & 151 Interconr	nect	323,500	11,325,750
AMOUNT BILLED			20,045,000	243,312,000
ESTIMATED INTERCONNECTION US	SAGE THIS PERIO	D FROM 152	0	0
PERCENT BILLED VS. PUMPED (INC	CLUDES INTERCO	NN)	98.25%	94.82%
GALLONS COMMERCIAL, APARTME	NTS, IRRIGATION		10,023,000	88,561,000
GALLONS RESIDENTAIL			10,022,000	159,987,000

HARRIS COUNTY MUNICIPAL UTILITY DISTRICT NO. 132 MAJOR MAINTENANCE SUMMARY January 2023



LIFT STATION MAINTENANCE

1. Cleaned Lift Station 1 on November 29, 2022 per preventative maintenance schedule.

Cost: \$9,430.16

2. Cleaned Lift Station 1 on December 20, 2022 per preventative maintenance schedule.

Cost: \$8,339.40



SEWER LINE MAINTENANCE

1. Ordered degreaser for the sewer mains on January 11, 2023.

Cost: \$1,426.68



WATER LINE MAINTENANCE

1. Investigated and exercised the fire hydrant valve at 19923 Eighteenth Fairway on January 9, 2023. Fire hydrant is still leaking.

Cost: \$1,202.89

2. Exposed, removed and replaced the leaking service line at 19726 Sweet Forest Lane on January 11, 2023. Backfilled and cleaned the area.

Cost: \$1,562.41

3. Leveled the area and replaced the sod at 18926 Atasca Oaks on January 19, 2023 after repairs.

Cost: \$1,217.76

4. Investigated and exposed the water leak under the driveway at 20022 Atasca Villas on January 26, 2023. Determined leak was on customer line, notified the customer, backfilled and flagged off the area.

Cost: \$1,155.88



1. Purchased and replaced the PO4 pump at Water Plant 2 on January 24, 2023. Tested for leaks, set the feed rate and placed back in service.

Cost: \$1,819.62

2. Investigated Water Plant 1 well tripping upon start up on January 21, 2023. Reset the alarm in PLC, monitored the well and checked the amperage.

Cost: \$1,124.62



ADMINISTRATIVE MAINTENANCE

1. There are no major maintenance items to report this month.



TX DOT Repairs

HARRIS COUNTY MUNICIPAL UTILITY DISTRICT NO. 132 HISTORICAL MAJOR MAINTENANCE SUMMARY Jan-23

	WATER PLANT #1	
REPAIR DATE	DESCRIPTION	COST
Jan-15	INSTALLED SECURITY SYSTEM	\$1,680.12
Feb-15	REPAIR LEAK ON PO4 PUMP	\$685.36
Mar-15	REPLACED BP3 OVERLOAD RELAY REPLACED MERCOID SWITCH	\$740.74 \$975.87
Jul-15	REPLACED AIR LINE	\$600.49
Jun-15	INSTALLED WELL LOANER MOTOR	\$1,320.23
Nov-15	REPAIRED WELL 1 WASHED AND CLEANED HPT	\$53,468.64 \$1,007.26
	INSTALLED WIRELESS PHONE SERVICE	\$7,007.20
Feb-16	WIRED IN BOOSTER PUMP 1	\$549.83
	INSTALLED ALTITUDE GAUGE	\$591.72
Jun-16	REPLACED 12" CHECK VALVE INSTALL AUTO DIALER LOANER	\$3,424.14 \$942.30
Sen-16	CLEAN GST 1	\$942.36 \$15,892.56
Sep-16	REPAIRED ATS	\$4,949.32
Nov-16	ANNUAL WELL TEST	\$550.00
Jan-1/	REPAIRED AUTO DIALER REPLACED SOIL AND SEED	\$1,615.3° \$1,354.62
Feb-17	REMOVED MANWAY	\$546.88
Mar-17	CLEANED THE GST AND HPT	\$2,254.55
Apr-17	REPAIRED BLEACH TANK DISPLAY	\$727.59
Apr-17	CONNECTED AIR COMPRESSOR TO HPT REMOVED MANWAY	\$1,504.7
Oct 17	DEDAIDED DI FACHLINE	\$559.50 \$667.10
Aug-17	REPAIRED BLEACH LINE CLEANED THE GST	\$4,770.49
Oct-17	REINSTALLED MANWAY	\$769.9
Sep-17	CLEANED GST AND HPT	\$6,234.49
Aug-17	REPLACED BP CONTACTS & WP2	\$6,923.54 \$671.69
Oct-17	REMOVED MANWAY CLEANED THE GST	\$1,782.73
Sep-17	REPLACED WELL MOTOR	\$42,445.70
Dec-17	REMOVED MANWAY	\$559.82
Dec-17	CLEANED GST 1, HPT 1 AND 3 CLEANED WELL CONTACT	\$3,054.39 \$908.20
	REPAIRED HOA BP3	\$908.20 \$624.80
	REINSTALLED MANWAY	\$873.74
Apr-18	REPLACED GASKET, REINSTALLED MANWAY	\$1,357.94
	REPLACED BATTERIES	\$585.43
May-18	REINSTALLED MANWAY REPLACED MANWAY GASKET	\$891.83 \$858.36
Jun-18	REMOVED MANWAY GASKET	\$836.65
Jun-18	CLEANED GST 2	\$5,101.70
	REINSTALLED MANWAY	\$582.67
Aug-18	REPLACED AIR CONDITIONER REPLACED AIR COMPRESSOR BELT	\$1,117.29 \$2,257.20
Aug-18	REPLACED BP2 PACKING	\$2,257.20 \$647.60
Nov-18	REPAIRED LEAKING AIR RELEASE VALVE	\$613.61
	REPLACED SOFT START	\$10,621.02
	REPLACED AIR RELEASE VALVE	\$579.31
Jan-19	REPAIRED WELL MOTOR REPLACED HOA SWITCH	\$29,801.20 \$877.35
Jun-19	REPLACED BLEACH PUMP	\$2,400.00
Jun-19	REPLACED AC PRESSURE SWITCH	\$1,031.91
Jul-19	INSTALLED BACKUP BLEACH PUMP	\$2,400.00
	REPLACED SOIL FROM BLEACH LEAK	\$2,453.95 \$732.37
	ADJUST A/C BELT CALIBRATE PLC	\$2.878.74
Oct-19	REPLACE A/C BELT	\$1,274.35
Oct-19	WELL TESTING	\$1,210.00
Mar-20	REPLACED GENERATOR BATTERIES	\$1,147.01
May-20	REPLACED BP4MOTOR REPAIRED GENERATOR EXHAUST	\$17,385.50 \$3,755.30
May-20	PURCHASED BLEACH PUMP ROLLER	\$1,949.24
May-20	SEALED WELL BASE	\$617.11
Jun-20	REPAIRED BULK HEAD	\$508.83
Oct-20	BYPASSED CONTROLS AND ADJUSTED SOFT START REPAIR LANSCAPE/SPRINKLER	\$1,923.83 \$2,725.80
	REPLACED HPT 3 PROBE ENCLOSURE	\$1,263.71
Sen-21	REPLACED A/C PRESSURE SWITCH	\$1.014.23
Oct-21	REPLACED WELL TIMER	\$1,652.09
Oct-21	REPLACED HPT1 AIR LINE	\$1,344.57
Feb-22	REPLACED JACKET HEATER INSTALL TEMP AIR LINE TO HPT2	\$1,918.11 \$1,004.11
May-22	WELL TESTING PRESSURE WASH AND CLEAN	\$1,430.00
May-22	PRESSURE WASH AND CLEAN REPLACED PHASE MONITOR	\$3,244.13
Aug-22 Aug-22	REPLACED BLEACH TANK METER	\$1,218.28 \$1,660.08
Sep-22	REPAIRED THE GATE	\$3.003.00
Sep-22	REPLACED THE A/C SOLENOID VALVE	\$1,693.16
	WELL TESTING	\$660.00
Aug-22 Dec-22	REPLACED AIR LINES REPAIRED EJECTION PUMP LEAK	\$3,410.00 \$1,198.02
200 22	TOTAL	\$293,806.20

	WATER PLANT #2	
REPAIR DATE	DESCRIPTION	COST
lan-15	INSTALLED SECURITY SYSTEM	\$1,321.6
Jan-15	REPLACED HPT PRESSURE SWITCH	\$716.8
Feb-15	REPLACE VENT SCREEN ON GST 2	\$523.3
	TIGHTENED WELL PHASE CONNECTIONS RESET SOFT START	\$566.7 \$1,287.4
Jun-15	REPLACED BOOSTER PUMP 2 BREAKER	\$5.977.5
Aug-15	REPLACED WELL MOTOR	\$32,302
	REMOVED MANWAY REPAIRED WELL METER	\$538. \$4,364.
Oct-15	CLEANED HPT	\$4,364.
Feb-16	REPAIRED BOOSTER PUMP MOTOR 1	\$4,199.
	REPLACED GENERATOR TRANSFER SWITCH	\$18,063.
	REPLACED OVERLOAD BLOCK ANNUAL WELL TEST	\$1,039. \$550.
Nov-16	PULLED BOOSTER PUMP MOTOR 3	\$517.
Dec-16	DEWIRED AND WIRED BP MOTOR 3	\$1,493.
Dec-16	REPAIRED BP MOTOR 3 REPLACED HPT PROBES	\$5,696. \$967.
	PULLED BP2 MOTOR	\$1,196.
Feb-17	REINSTALLED BP MOTOR 1	\$3.631.
	INVESTIGATED GENERATOR TRANSFER	\$559.
Aug-17	CHECKED IN WATER PLANT 1 AND 2 REINSTALLED MANWAY	\$509. \$615.
	CLEANED AND REINSTALL MANWAY GST 2	\$1,103.
Sep-17	VACTORED AND CLEANED GST	\$3,995
	INSTALL/REMOVE TEMP WIRING	\$577.
	REPLACE CHEMICAL ROOM BREAKER INSTALLED LOANER BREAKER	\$716. \$1.742.
	REPLACED BOLTS ON SECURITY LIGHT POLE	\$1,742.
May-18	PUCHASED CONTROL TRANSFORMER	\$4,790
	REPLACED BOOSTER PUMP 3 STARTER	\$4,232
	REPLACED SITE GLASS AND SUPPORTS REPLACED BP MOTOR 1	\$736. \$5,992
Sep-18	REPAIR BP2	\$5,992 \$5,041
Nov-18	REPLACED 12" GATE VALVE	\$3,749
	INSTALLED LEVEL TRANSDUCER	\$1,146.
	REINSTALLED MANWAY SET GST CONTROLS	\$1,063. \$612.
Feb-19	REPLACED WELL MOTOR CONTACTS	\$1,637
Feb-19	PURCHASED AIR RELEASE VALVE	\$2,490
Mar-19	REINSTALLED GST 2 MANWAY	\$859.
	GLEANED GST 2 CLEANED AIR RELEASE VALVE	\$4,950. \$951.
May-19	REPLACED TIMER	\$1.015
Jun-19	REPLACED BLEACH PUMP	\$2,400
Jun-19	REPLACED LEAKING BLEACH PIPE INSTALLED BACKUP BLEACH PUMP	\$617. \$2,400.
	INSTALLED BACKUP BLEACH PUMP	\$2,400. \$2,400.
	ADJUSTED MILTRONICS	\$1,123
Nov-19	REPAIR AIR RELEASE VALVE	\$543.
	REPAIRED LIGHTS/SECURITY	\$840
	REPAIRED AIR RELEASE VALVE REPLACED BLEACH PUMP TUBE	\$3,462 \$873
Mar-20	INSTALL SURGE PROTECTION	\$2.964
	REPAIR LIGHTS	\$1,576
Mar-20	REPLACED GST LEVEL GAUGE	\$3,365
	REPLACED GENERATOR BATTERIES REPLACED LED LIGHTS	\$698. \$1,452.
Feb-21	INSTALL ISOLATION VALVE HPT	\$1,182
Apr-21	INSTALL DRAIN LINE/REPAIR PACKING	\$1,363.
May-21	PRESSURE WASHED HPT 2	\$1,565
Sep-21 Aug-21	REPLACED GATE VALVE BOLTS BP2 REPLACED AIR CONDITIONER	\$2,066. \$1,656
Sep-21	PULLED BP2	\$1,441.
	REPLACED BOOSTER PUMP 2	\$34,199
May-22	REPLACED AIR RELEASE VALVE REPAIRED GENERATOR	\$6,532 \$2,701
Aug-22	REPLACED BOOSTER PUMP 2 MOTOR	\$2,701
Oct-22	WELL TESTING	\$660
Jan-23	REPLACED PO4 PUMP	\$1,819.
	TOTAL	\$217,178

REPAIR DATE	LIFT STATION #1	
	DESCRIPTION	COST
Jan-15	INSTALLED SECURITY SYSTEM	\$1,288.0
	REPLACED GENERATOR BATTERIES RESET GENERATOR ANNUCIATOR	\$667.0 \$610.5
Jan-15	RESET GENERATOR ANNUCIATOR RESET LIFT PUMP 3	\$610.5 \$1.482.4
Inn-16	MONITORED LIFT STATION	\$3.005.9
Feb-16	FABRICATED PANEL	\$830.6
Apr-16	INSTALLED BATTERY CHARGER DERAGGED LIFT PUMPS	\$555
Apr-16	DERAGGED LIFT PUMPS	\$2,080.0
May-16	REPLACED NATURAL GAS LINE	\$1,130.4 \$756.5
Jun-16	MODIFIED CHECK VALVE REINSTALLED LP3	\$7,629.
	CLEANED LIFT STATION	\$28,429.
	CLEANED LP 1	\$1,402.6
Aug-16	CLEANED BOTH LPS	\$2,012.4
	PURCHASE LIFT PUMPS	\$85,987.5
Aug-16	PULL AND CLEAN LIFT PUMPS	\$1,903.
Aug-16	INSTALL LP 3 REPLACED BREAKERS AND OVERLOADS	\$1,280. \$6,292.
		\$6,292.
Jul-17 Aug-17	PULL AND CLEAN LP 1 AND 2 CLEANED LIFT STATION AFTER HURRICANE REPLACED RELAYS	\$916. \$9.682.
Aug-17	REPLACED RELAYS	\$601
		\$2,133.
Sep-17	REPLACED GENERATOR BATTERIES	\$1.091.
	PULLED AND CLEANED LIFT PUMPS	\$1,112.
Jun-18	PULLED AND CLEANED LIFT PUMPS	\$847.
Jul-18	PULLED AND CLEANED LIFT PUMPS	\$955.0
Aug-18	REAPRIED GUIDE RAILS	\$1,067.0
Sep-18	PULL LP2	\$1,102.6 \$916
	REPLACE DAMPENER CLEANED LIFT STATION	
	REPLACED SURGE PROTECTION	\$5,459. \$1,088.
	INSTALLED CONTROL PANEL EXHAUST FAN	\$2,303.
Nov-18	REPAIRED RAILS	\$2.661
	INSTALLED SOFT START	\$2,792. \$17,500.
.lan-19	REPAIRED LIFT PLIMP 2	\$17.500
Jan-19	REPAIRED LIFT PUMP 2 WIRED IN AND TESTED LP2	\$566.0
Jan-19	PULLED LP 1	\$989.
Dec-18	PURCHASED GUIDE RAIL BRACKET	\$825.
Apr-19	REPAIRED LP 1	\$18,168.
Apr-18	REPAIRED MIXER PUMPS	\$1,531.
Apr-19	PULL LP 3	\$516.
May-19	CLEANED LIFT STATION DUE TO GREASE REPLACED GENERATOR BATTERIES	\$25,808. \$643.
Jun-19	REPLACED LP3 CONTACTS	\$1,722.
Out 10	PULL LP 2	\$1.053.
	WIRE IN AND TEST LP2	\$1,071.
	PICK UP/DELIVER MIXERS	\$536.
Dec-19	REPAIRED LP2 CHECK VALVE	\$2.761.
	ADDITIONAL LS CLEANING	\$6,068.
	REPAIRED GUIDE RAIL	\$5,824.
Mar-20	REPLACE AUTO DIALER KEYPAD	\$1,622.
	PURCHASED/INSTALLED MIXERS	\$22,241.
Apr-20	CLEANED LIFT PUMPS	\$1,176. \$509
Apr-20	REPAIRED 2" AIR RELEASE VALVE DEWIRED LP 1	\$1,186.
May-20	PULL AND CLEAN LP 1 AND 2	\$1,182.
	INSTALL SPARE LP	\$1,075.
Jun-20	CLEANED CHECK VALVE 1	\$1,279.
Aug-20	REPAIRED LP 1	\$24,109.
Aug-20	INSTALLED RENTAL GENERATOR REPLACED FLOATS	\$10,441.
Sep-20	REPLACED FLOATS	\$1,184.
Oct-20	REPLACED MISSING GENERATOR CABLES	\$1,703.
	PULLED AND DELIVERED MIXERS TO SHOP	\$1,587.
	CLEANED LS GENERATOR RENTAL	\$8,764. \$9,026.
Jan-21	GENERATOR RENTAL CLEANED LS	\$9,026. \$10,369.
Jan-21	SET UP/TAKE DOWN GENERATOR	\$1,386.
	GENERATOR RENTAL	\$15,552.
Mar-21	CLEANED LS	\$17,577.
	CLEANED LS	\$9.294.
	ANNUAL ELECTRICAL PM	\$1,059.
May-21	GENERATOR RENTAL	\$8,023.
Jun-21	GENERATOR RENTAL	\$4.011.
	GENERATOR RENTAL	\$8,023.
	INSTALLED NEW VFD LP 3	\$5,473.
Jul-21	DEWIRE AND PULL LP3	\$1,014.
Jul-21	CLEANED LS	\$9,270.
Aug-21	GENERATOR RENTAL	\$8,023.
Aug-21	CLEANED AND REPAIRED GUIDE RAILS GENERATOR RENTAL	\$2,750. \$4,217.
Sep-21	CLEANED LP1 CHECK VALVE	\$4,217.
	REPLACED LIGHT BULBS	\$1,457.
Sep-21	MET PROCED LIGHT BULDO	\$6,050.
Aug-21	CLEANED LS	
Aug-21 Sep-21	CLEANED LS REPLACED CHECK VALVE 1	\$5.678
Aug-21 Sep-21 Oct-21 Nov-21	REPLACED CHECK VALVE 1	\$5,678.
Aug-21 Sep-21 Oct-21 Nov-21 Oct-21	REPLACED CHECK VALVE 1 CLEANED LS GENERATOR RENTAL	\$5,678. \$1,632. \$4,217.
Aug-21 Sep-21 Oct-21 Nov-21 Oct-21 Nov-21	REPLACED CHECK VALVE 1 CLEANED LS GENERATOR RENTAL CHECK ATS AND WIRE UP GENERATOR	\$5,678. \$1,632. \$4,217. \$1,619.
Aug-21 Sep-21 Oct-21 Nov-21 Nov-21 Nov-21	REPLACED CHECK VALVE 1 CLEANED LS GENERATOR RENTAL CHECK ATS AND WIRE UP GENERATOR GENERATOR RENTAL	\$5,678. \$1,632. \$4,217. \$1,619. \$2,367.
Aug-21 Sep-21 Oct-21 Nov-21 Nov-21 Nov-21 Nov-21	REPLACED CHECK VALVE 1 CLEANED LS GENERATOR RENTAL CHECK ATS AND WIRE UP GENERATOR GENERATOR RENTAL CLEANED CHECK VALVE 1	\$5,678. \$1,632. \$4,217. \$1,619. \$2,367. \$1,055.
Aug-21 Sep-21 Oct-21 Nov-21 Oct-21 Nov-21 Nov-21 Nov-21 Nov-21	REPLACED CHECK VALVE 1 CLEANED LS GENERATOR RENTAL CHECK ATS AND WIRE UP GENERATOR GENERATOR RENTAL CLEANED CHECK VALVE 1 REBULT GENERATOR	\$5,678. \$1,632. \$4,217. \$1,619. \$2,367. \$1,055. \$33,643.
Aug-21 Sep-21 Oct-21 Nov-21 Oct-21 Nov-21 Nov-21 Nov-21 Oct-21	REPLACED CHECK VALVE 1 CLEANED LS GENERATOR RENTAL CHECK ATS AND WIRE UP GENERATOR GENERATOR RENTAL CLEANED CHECK VALVE 1 REBUILT GENERATOR GENERATOR GENERATOR GENERATOR RENTAL	\$5,678. \$1,632. \$4,217. \$1,619. \$2,367. \$1,055. \$33,643. \$4,011.
Aug-21 Sep-21 Oct-21 Nov-21 Oct-21 Nov-21 Nov-21 Nov-21 Oct-21 Mar-22	REPLACED CHECK VALVE 1 CLEANED LS GENERATOR RENTAL CHECK ATS AND WIRE UP GENERATOR GENERATOR RENTAL CLEANED CHECK VALVE 1 REBUILT GENERATOR GENERATOR RENTAL REPLATED ALTO DIALER	\$5,678.1 \$1,632.1 \$4,217.1 \$1,619.1 \$2,367.1 \$1,055.1 \$33,643.1 \$4,011.1
Aug-21 Sep-21 Oct-21 Nov-21 Oct-21 Nov-21 Nov-21 Nov-21 Oct-21 Mar-22 Mar-22	REPLACED CHECK VALVE 1 CLEANED LIS GENERATOR RENTAL GENERATOR RENTAL CLEANED CHECK VALVE 1 REBUILT GENERATOR GENTAL REPAIRED AUTO DIALER PURCHASED TRACE MATS	\$5,678. \$1,632. \$4,217. \$1,619. \$2,367. \$1,055. \$33,643. \$4,011. \$1,264. \$6,628.
Aug-21 Sep-21 Oct-21 Nov-21 Nov-21 Nov-21 Nov-21 Nov-21 Oct-21 Mar-22 Mar-22 Apr-22	REPLACED CHECK VALVE 1 CLEANED LS GENERATOR RENTAL GENERATOR RENTAL CLEANED WHEN TAL CLEANED WHEN TAL CLEANED WHEN TAL GENERATOR RENTAL GENERATOR RENTAL GENERATOR RENTAL REPLACED AUTO DALER PURCHASED TRACK MATS CLEANED LIFT STATON	\$5,678. \$1,632. \$4,217. \$1,619. \$2,367. \$1,055. \$3,643. \$4,011. \$1,264. \$6,628.
Aug-21 Sep-21 Oct-21 Nov-21 Nov-21 Nov-21 Nov-21 Oct-21 Mar-22 Apr-22 Jul-22	REPLACED CHECK VALVE 1 CLEANED US GENERATOR RENTAL CHECK ATS AND WIRE UP GENERATOR GENERATOR RENTAL CLEANED CHECK VALVE 1 REBUILT GENERATOR GENERATOR RENTAL REPAIRED AUTO DIALER PURCHASED TRACE MATS CLEANED LIFT STATION PULL AND CLEAVED LP	\$5,678. \$1,632. \$4,217. \$1,619. \$2,367. \$1,055. \$33,643. \$4,011. \$1,264. \$6,628. \$17,282. \$2,899.
Aug-21 Sep-21 Oct-21 Nov-21 Oct-21 Nov-21 Nov-21 Nov-21 Mar-22 Mar-22 Jun-22 Jun-22	REPLACED OHEOX VALVE 1 CLEAMED LS GENERATOR REITHAL CHECK AT SAMD WRE UP GENERATOR GENERATOR REITHAL CLEAMED CHECK VALVE 1 REBULT GENERATOR GENERATOR REITHAL CLEAMED CHECK VALVE 1 REBULT GENERATOR PURCHASED TRACK MATS CLEAMED LIFT SATTON PULL AND CLEAMED LP CLEAMED LIFT SATTON PULL AND CLEAMED LP CLEAMED LIFT SATTON	\$5,678. \$1,632. \$4,217. \$1,619. \$2,367. \$1,055. \$3,4011. \$1,284. \$6,628. \$17,282. \$2,899. \$8,899.
Aug-21 Sep-21 Oct-21 Nov-21 Oct-21 Nov-21 Nov-21 Nov-21 Mar-22 Mar-22 Jul-22 Jun-22 Nov-22	REPLACED CHECK VALVE 1 CLEANED US GENERATOR RENTAL CHECK ATS AND WIRE UP GENERATOR GENERATOR RENTAL CLEANED CHECK VALVE 1 REBUILT GENERATOR GENERATOR RENTAL REPAIRED AUTO DIALER PURCHASED TRACE MATS CLEANED LIFT STATION PULL AND CLEAVED LP	\$5,678. \$1,832. \$4,217. \$1,619. \$2,367. \$1,055. \$3,643. \$4,011. \$1,264. \$6,628. \$17,282. \$2,899. \$8,849. \$1,403. \$1,109.

	LIFT STATION #2	
REPAIR		
DATE	DESCRIPTION	COST
	AGGED PUMPS	\$1,392.91
	ALLED NEW CABLE HOLDERS	\$1,073.97
	ANED LIFT STATION	\$859.60
	OWER/TRANSFER SWITCH GLITCH	\$1,463.09
	ANED ATS AFTER HURRICANE	\$582.88
Apr-18 PULI		\$715.18
Jun-18 REP		\$12,164.02
	ANED LIFT STATION	\$2,246.24
	LACED GENERATOR	\$37,950.00
	LACED LP2 IMPELLER	\$3,968.13
	LACED LP1 IMPELLER	\$3,982.48
	LACED LP 1 HANDLE	\$715.74
May-19 CLE	ANED LIFT STATION	\$2,020.88
Dec-19 PULI	AND CLEAN LP1	\$563.98
Dec-19 UPD	ATE DIALER	\$537.73
Oct-20 CLE	ANED LIFT STATION	\$1,573.39
Feb-22 REP	LACED FLOAT	\$1,375.22
Mar-22 INVE	STIGATE CONTROLLER	\$1,666.30
Mar-22 REP	LACED FLOATS	\$2,129.48
May-22 CLE	ANED LIFT STATION	\$1,377.42
Mar-22 REP	LACED HYDRO RANGER	\$3,583.75
TOT	AL	\$81,942.39

	LIFT STATION #3	
REPAIR DATE	DESCRIPTION	COST
Jan-15	INSTALLED SECURITY SYSTEM REPLACED CONTACTS ATS	\$1,311.01 \$649.23
	REPARED LP1	\$649.2. \$5.357.68
	REPAIRED GATE	\$534.60
Oct-16 May-17	CLEANED LS CLEANED LIFT STATION	\$875.3 \$803.1
Aug-17	PULLED AND INSPECT LP3	\$550.63
	PULLED AND CLEANED LP3 REPLACED POWER SUPPLY	\$680.3 \$1,224.5
Sep-17	REPLACED MERCOID SWITCH	\$569.30
	7 BYPASSED PUMP SET POINTS 7 REPLACED AUTO DIALER	\$709.5i \$2,277.9i
Apr-18	REPLACED ATS	\$5,081.63
Apr-18	DEWIRED LP2 SET UP BYPASS	\$656.5
	RETURNED RENTAL BYPASS PUMP VACTORED LIFT STATION	\$811.0 \$1.932.7
	REPLACED GENERATOR	\$37,950.0
	REPLACED FLOODED EQUIPMENT REPLACED AIR CELL	\$8,500.00 \$733.80
May-19	CLEANED LIFT STATION	\$1,428.4
Sep-20	REPLACED AIR CELL CLEANED LIFT STATION	\$1,659.3 \$1,220.6
Nov-21	CLEANED LIFT STATION	\$1,205.5
	TOTAL	\$76,723.0
		φ, υ, / 23.0

REPAIR		Jan-19 8954 SHIREVIEW - C	\$3,133,26
DATE ADDRESS Jan-15 8627 PINES PLACE - C	COST \$4,328.75	Jan-19 20526 PERRYOAK - C Jan-19 20014 EITHGEENTH FAIRWAY - C Jan-19 20515 RIVERSIDE PINES - C	\$4,308.30 \$4,679.65 \$2,197.77
Jan-15 8627 PINES PLACE - C Jan-15 ATASCOCITA TRACE: ATASCOCITA RD Feb-15 W LAKE HOUSTON; FM 1960 Feb-15 20350 ALLEGRO SHORES - I	\$1,863.59 \$1,736.47 \$1,148.67	Feb-19 8523 ATSCOCITA LAKE - I Feb-19 6909 ATASCOCITA RD - I May-19 8510 PINIES DI ACE - C	\$2,681.76 \$4,981.66 \$2,932.66
PED-15 20300 ALLEGRO SMORES - I Mar-15 8388 ATASCOCITA LAKE WAY - C Mar-15 8406 ATASCOCITA LAKE WAY - C Jun-15 21222 ATASCOCITA PLACE - I Jun-15 PINE ECHO; PINE SHORES - C	\$2,408.44 \$2,491.30 \$2,135.64	Mar-19 19511 SHOREVIEW - I Mar-19 18915 ATASCA OAKS - C Mar-19 7806 BEAVER LAKE - C	\$2,347.55 \$767.27 \$3,399.42
Jun-15 KINGS RIVER;ATASCOCITA SHORES - I	\$4,643.85 \$2,467.00 \$57,350.34	Mar-19 8247 MAGNOLIA GLEN - I Apr-19 8343 ATASCOCITA LAKE WAY - I Apr-19 KINGS PARKWAY;FM 1960	\$1,271.55 \$5,779.41 \$4,448.37
Jun-15 // 2003 LAKE MISI - C Jun-15 2002 PERRYOAK - C Jun-15 2003 MAGNOLIA GLEN - I Jun-15 2001 ARROW COVE - C Jun-16 PINE ECHO-PINE SHORES - I Jul-15 2003 ATASCOCITA SHORES - C Jul-15 CLEANED AND OPERATED VALVES Jul-15 CLEANED AND OPERATED VALVES	\$3,480.62 \$2,861.71 \$3,915.68 \$3,967.68	May-19 8303 ACAPULCO COVE - I May-19 8346 ATASCOCITA LAKE WAY - C May-19 DISTRICT AREA - METER TESTING Jun-19 7711 PINE CUP - C	\$2,789.52 \$4,363.14 \$12,111.00 \$3,314.00
Jul-15 PINE ECHO, PINE SHORES - I Jul-15 20339 ATASCOCITA SHORES - C Jul-15 CLEANED AND OPERATED VALVES	\$6,434.08 \$10.293.06	Jun-19 8019 SEVENTEENTH GREEN - C	\$8,023.69 \$2,741.94
Jul-15 19611 PINE CLUSTER - C Sep-15 7903 DEATON - C Aug-15 8003 HURST FOREST - C Aug-15 19711 HURSTWOOD - C	\$1,263.90 \$2,727.43 \$993.98 \$993.98	Jun-19 7211 ATASCOCITA ROAD - I Jun-19 6803 ATASCOCITA ROAD - I Jun-19 6803 ATASCOCITA ROAD - I Jun-19 8307 LAIREL LEAF - I Jul-19 7525 FM 1960 - I	\$676.47 \$1,401.13 \$2,899.79 \$2,832.29
Oct-15 20510 SUNNY SHORES - C Oct-15 20206 ATASCOCITA LAKE	\$3,199.05 \$1.366.75	Jul-19 8419 PINE SHORES - C Jul-19 KINGS PARKWAY FV - C	\$5,084.61 \$2,641.50
Oct-15 8334 BUNKER BEND - C Oct-15 7802 HURST FOREST - C Aug-15 8315 SHORE GROVE - C	\$7,911.10 \$1,788.86 \$514.21 \$3,394.63	Aug-19 8502 FM 1960 - C Aug-19 8300 FM 1960 - C Aug-19 8742 TIMBER VIEW - C Aug-19 8744 DIRES DI ACE - C	\$3,212.52 \$1,322.76 \$10,641.36 \$4,298.80 \$1,941.12
Aug-15 8315 SHORE GROVE - C Oct-15 20543 ATASCOCITA SHORES - C Oct-15 8723 PINES PLACE - C Oct-15 20506 ATASCOCITA SHORES - C Sep-15 20310 SPOONWOOD - C	\$3,747.85 \$3,661.83 \$11,368.97	Aug-19 5342 TIMBER VIEW - C Aug-19 514 PINES PLACE - C Aug-19 514 PINES PLACE - C Aug-19 2011 EIGHTEENTH FAIRWAY - I Aug-19 3800 FINES PLACE - C	\$3,996.45 \$5,173.78
Sep-15 /065 FM 1960 - I Oct-15 7710 HURST FOREST - C	\$1,182.14 \$4,325.73 \$1,691.54	Sep-19 8097 PINES PLACE - C Oct-19 19703 SWEETGUM FOREST - I Oct-19 20403 WOODSONG - I Oct-19 8026 TWEFLTH FAIRWAY - C Oct-19 20700 ATASCOCITA SHORES - I	\$1,468.25 \$1,072.41 \$4,164.82
Oct-15 8906 SHOREVIEW - I Oct-15 19807 AUTUMN CREEK - C Oct-15 8331 LAUREL LEAF - C Oct-15 19523 AUTUMN CREEK - C	\$2,661.06 \$3,068.52 \$5,227.53	Oct-19 20700 ATASCOCITA SHORES - I Oct-19 SUNNY SHORES - C Oct-19 20230 ATASCOCITA LAKE - C Oct-19 19151 PINE CLUSTER - C Oct-19 PINE ECHO - C	\$1,115.54 \$2,476.59 \$1,947.71
Oct-15 19623 AUT DWN CREER - C Oct-15 2007 FM 1980 Oct-15 20319 ATASCOCITA SHORES Oct-15 19808 HURSTWOOD - C Oct-15 7807 BEAVER LAKE - C	\$5,442.06 \$9,045.70 \$2,863.62 \$6,303.04	Oct-19 19619 PINE CLUSTER - C Oct-19 PINE ECHO - C Oct-19 PINES PLACE - C	\$3,702.60 \$2,893.00 \$27,052.51 \$8,828.37
Oct-15 7807 BEAVER LAKE - C Oct-15 8930 SHOREVIEW - C Oct-15 8218 AMBER COVE - C	\$1,034.92 \$1,171.50	Oct-19 PINES PLACE - C Oct-19 PINES PLACE - C Nov-19 7011 FM 1960 - C Dec-19 20268 IV POINT - C Dec-19 20123 SUNN Y SHORES - C	\$3,246.32 \$4,088.15
Oct-15 // 2007 MEAVER LAKE - C Oct-15 // 2008 MOREVIEW - C Oct-15 // 2028 MMBER COVE - C Oct-15 // 2027 WHEFTH FAIRWAY - C Oct-15 // 19703 SWEET FOREST - C Nov-15 // 2007 SUNNY SHORES - C Nov-15 // 19515 GAMBLE OAK - C	\$12,269.95 \$1,919.39 \$2,556.33	Dec-19 20123 SUNN Y SHORES - C Dec-19 19514 SANDY SHORE - C Dec-19 20914 ATASCOCITA POINT - C Jan-20 4823 ATSCOCITA LAKE WAY - C Jan-20 20415 WOODSONG - I	\$3,340.57 \$4,932.70 \$3,494.87 \$2,375.39
Nov-15 19515 GAMBLE DAK - C Nov-15 20006 LEGEND DAK - C Nov-15 20393 ALLEGRO SHORES - C Dec-15 20411 PERRYDAK - I Nov-15 20116 MAGNOLIA BEND - C	\$1,568.42 \$4,049.35 \$4,935.76	Jan-20 8318 BUNKER BEND - C Jan-20 8727 PINES PLACE - C	\$3,834.88 \$5,074.19
Dec-15 20411 PERRYOAK - I Nov-15 20115 MAGNOLIA BEND - C Jan-16 8218 AMBER COVE - I Nov-15 20014 EIGHTEENTH FAIRWAY - I	\$1,902.17 \$1,644.72 \$1,903.00	Jan-20 7503 KINGS RIVER - C Jan-20 7702 PINEHURST SHADOW - C Mar-20 8247 MAGNOLIA GLEN - i Feb-20 20514 PERRYOAK - I	\$3,475.19 \$5,211.67 \$1,407.81 \$1,228.68
Dec-15 20115 ATASCOCITA SHORES - I Jan-16 8007 SEVENTEENTH GREEN - C	\$6,256.40 \$4,903.00 \$2,936.31 \$2,225.98	Feb-20 8015 SEVENTEENTH GREEN - C Feb-20 19503 ATASCOCITA SHORES - I	\$8,899.16 \$3,740.17
Jan-16 19511 SWEETGUM FOREST - C Nov-15 8602 PINE SHORES - I Aug-15 20015 PINEHURST BEND - I Feb-16 8230 MAGNOLIA GLEN - C	\$2,225.98 \$2,102.09 \$556.01 \$1,959.73	Mar-20 19907 PINEHURST TRAIL - I Mar-20 20220 ATASCOCITA SHORES - C Mar-20 8503 PINES PLACE - c Feb-20 20226 ATASCOCITS SHORES - C	\$4,387.88 \$2,887.00 \$3,289.96 \$1,131.41
Feb-16 20510 RIVERSIDE PINES - C	\$6,046.17 \$4,834.19 \$3,280.48	Apr-20 20507 FOREST STREAM - I Apr-20 19623 HURSTWOOD - I	\$1,533.44 \$1,207.69
Pes-16 8003 PIOSEST FOREST - C Nov-15 20010 EIGHTEENTH FAIRWAY - I Jan-16 8014 PINE CUP - I Mar-16 20315A SUNNY SHORES - C Dec-15 8300 PM 1980 EAST - C Mar-16 19619 GAMBLE OAK - C	\$2,097.78 \$3,048.30 \$2,444.82	Apr-20 8114 PINE GREEN - c Apr-20 8502 PINES PLACE - I May-20 7811 TAMARRON COURT - C May-20 19510 SWEETGUM FOREST - C	\$3,466.05 \$1,961.91 \$8,874.93 \$3,317.36
Mar-16 19619 GAMBLE OAK - C Apr-16 8202 SHOREGROVE - C Apr-16 19726 SWEET FOREST - I	\$3,442.58 \$1,601.23 \$940.57	May-20 7811 TAMARRON COURT - C May-20 7811 TAMARRON COURT - C May-20 18510 SWEETGUM FOREST - C May-20 2010 PERFOVOAK - I May-20 8707 PINES PLACE - I May-20 20119 ATASCOCTA SHORES - I	\$1,679.26 \$2,152.24 \$3,768.72
Mar-16 19619 GAMBLE OAK - C Apr-16 8022 SHOREGROVE - C Apr-16 19726 SWIEET FOREST - I May-16 8222 SHOREGROVE - I May-16 ATASCA OAKS - C May-16 2022 ATASCO COTA SHORES - C May-16 2022 ATASCO COTA SHORES - C May-16 2022 ATASCO COTA SHORES - C Jul-16 8020 ARROW COVE - C Jul-16 8020 ARROW COVE - C Jul-16 8015 SEVENTEENTH GREEN - C Jul-16 1802 ARROW COVE - C	\$716.40 \$2,986.82 \$3,146.90	May-18 1 NOBLE RUN - I	\$513.87 \$1,706.43 \$3,083.68
Mar-16 20003 PINEHURST PLACE - C May-16 21222 ATASCOCITA PINES - C Jun-16 8202 ARROW COVE - C	\$8,421.19 \$1,603.25 \$5,925.15	May-20 BM07 PINE SHORES - C July 20 7821 FM 1900 E - C July 20 7821 FM 1900 E - C July 20 7821 FM 1900 E - C July 20 1970 SWEET FOREST: 1 July 20 20406 DW0N MST - I July 20 20406 DWN MST - I July 20 2050 FM PERS - C Aug-20 20510 RIVE RSIDE PINES - C	\$1,207.69 \$3,052.98 \$3,219.16
Jul-16 8015 SEVENTEENTH GREEN - C Jul-16 19623 AUTUMN CREEK - C Jul-16 8722 SUMMIT PINES - I	\$2,039.37 \$7,138.91 \$664.23 \$1,042.55	Jul-20 20406 DAWN MIST - I Aug-20 21102 ATASCOCITA PINES - C Aug-20 20510 RIVERSIDE PINES - C	\$1,600.83 \$3,048.76 \$2,261.27 \$3,812.63
Jul-16 19823 AUTUMN CREEK - C Jul-16 8722 SUMMT PINES - I Jul-16 7807 CHERKY PLACE CT - I May-16 7815 LAKE MIST COURT - I Jul-16 19507 AUTUMN CREEK - C Aug-16 20374 ACAPULCO COVE - C Aug-16 7707 PINE CUP - I SEP-16 3806 SHOKEVIEW - I	\$2,037.52 \$6.193.83	Aug-20 8007 TWELFTH FAIRWAY - C Aug-20 19298 W LAKE HOUSTON - I Aug-20 20510 PERRYOAK - C Sep-20 2038 ATASCOCITA SHORES - C Sep-20 PM 1960	\$3,330.52 \$6,813.24
Jul-16 19507 AUTUMN CREEK - C Aug-16 20347 ACAPULCO COVE - C Aug-16 7707 PINE CUP - I	\$2,703.02 \$3,782.50 \$1,962.85	Sep-20 20338 ATASCOCITA SHORES - C Sep-20 FM 1960 Sep-20 20518 FOREST STREAM - C Sep-20 8338 BUNKER BEND - I	\$9,314.38 \$5,203.91 \$9,852.50 \$2,255.06
Sen-16 8523 PINES PLACE - C	\$2,270.74 \$1,115.74 \$3,078.73	Sep-20 8338 BUNKER BEND - I Oct-20 19818 SWEETGUM FOREST - C Oct-20 8003 SEVENTEENTH GREEN - C Oct-20 8002 TWELFTH FAIRWAY - I Oct-20 8300 FM 1960 - C	\$4,106.41 \$4.457.91
Oct-16 19619 AUTUMN CREEK - I Oct-16 8115 PINE GREEN - C Oct-16 20103 MAGNOLIA BEND - C	\$1,015.41 \$1,997.90 \$3,567.03 \$2,416.66	Oct-20 8002 I WELF H FARWAY - I Oct-20 8300 FM 1960 - C Oct-20 FM 1960 Nov-20 8311 ATASCOCITA LAKE - I Dec-20 20319 SPOONDWOOD - I	\$2,493.66 \$2,290.03 \$18,984.35 \$3,494.13
Nov-16 8122 TWELFTH FAIRWAY - C Nov-16 2018 PINEHURST PLACE - C Oct-16 6725 ATASCOCITA POAD - C	\$2,382.16 \$969.47 \$3.655.78	Dec-20 20319 SPOONDWOOD - I Jan-21 20110 ATASCOCITA LAKE - I Esh-21 18018 TOWN CENTER - C	\$2,915.18 \$2,994.38 \$1,893.55
CH-16 8115 PREC GREEN - C CH-18 20103 MAGNULA BEND - C CH-18 20103 MAGNULA BEND - C CH-18 20103 MAGNULA BEND - C Nov-16 8127 WIFELTH FARWAY - C Nov-16 2010 PREVIOUST PLACE - C CH-16 8725 ATASCOCTTA ROMD - C Nov-16 2010 PREVIOUST PLACE - C Nov-16 2010 THE PLACE - C Nov-16 2010 THE PLACE - C Nov-16 2015 MAGNULA BEND - 1 Nov-16 8027 FIRST BOD EAST - C NOV-16 8027 FIRST BOD	\$3,400.30 \$2,748.21 \$1,653.26	Dec: 20 20319 SPCONDWOOD -1 Jan-21 20110 ATASCOCTA LAKE -1 Feb-21 18918 TOWN CENTER - C Feb-21 8019 SEVENTEENTH GREEN - C Feb-21 8019 SEVENTEENTH GREEN - C Feb-21 7808 MAGNOLD COVE - 1	\$4,492.50 \$5,775.22 \$1,442.50
Nov-16 6626 FM 1960 EAST - C Nov-16 8111 PINE GREEN - C Dec-16 7910 SEVENTEENTH GREEN - C	\$3,515.75 \$2,094.02 \$4,720.61	Peb-21 8019 SEVENT LEAR IN HIGHERN - C Feb-21 7050 MAGNOLIDA COVE - I Mar-21 7625 FM 1960 E - C Mar-21 8411 FM 1960 - C Mar-21 7710 LAGO VISTA - I Mar-21 8215 AMBER COVE - C Mar-21 19240 W LAKE HOUSTON	\$14,305.99 \$1,155.64 \$3,425.63
Dec-16 2031 ACPULCO COVE - C Dec-16 2031 ACPULCO COVE - C Dec-16 2031 ACPULCO COVE - C Dec-16 2031 ALLEGRO SHORES - C Jan-17 7514 PINEHURST TRAIL - C Jan-17 8406 ATASCOCITA LAKE WAY - C Dec-16 7501 FM 1980 EAST - C Feb-17 20008 LUCIA - C	\$4,653.77 \$4,723.76 \$2,468.99 \$2,094.11	Mar-21 8215 AMBER COVE - C Mar-21 19240 W LAKE HOUSTON Apr-21 7214 FM 1960 Apr-21 FM 1960	\$4,616.04 \$2,836.16 \$6,558.36 \$15,726.20
Jan-17 8406 ATASCOCITA LAKE WAY - C Dec-16 7501 FM 1960 EAST - C Feb-17 20006 LUCIA - I	\$23,597.73 \$2,046.02	May-21 19211 W LAKE HOUSTON May-21 7501 FM 1960	\$10,233.38 \$4,346.71
Jan-17 20266 IVY POINT - C Feb-17 8102 TWELFTH FAIRWAY - C Mar-17 8319 LAUREL LEAF - C Mar-17 20010 FAWN HOLLOW - C	\$2,705.39 \$735.54 \$4,390.59 \$2,341.45	May-21 7417 FM 1960 May-21 7811 LAKE MIST - C May-21 7417 FM 1960 Jun-21 FM 1960	\$1,704.52 \$24,526.57 \$1,112.55 \$1,237.82
Mar-17 8739 PINES PLACE - C Any-17 19928 EIGHTEENTH EAIPWAY - I	\$2,341.45 \$6,007.08 \$2,120.55 \$2,603.08	Jul-21 20307 SUNNY SHORES - I Jul-21 7126 FM 1960	\$2,598.11 \$2,840.99
Apr-17 19510 SUNCOVE - C May-17 8619 PINES PLACE - C May-17 20335 ACAPULCO COVE - I May-17 8323 LAUREL LEAF - C	\$2,603.08 \$2,353.85 \$2,286.13 \$3,258.79	Jun-21 FM 1960 - 2585563 Jul-21 8602 FM 1960 Jul-21 7771 LAGO VISTA - C Jul-21 6300 KINGS PARKWAY	\$1,266.71 \$1,193.96 \$3,852.26 \$1,430.00
May-17 7815 MAGNOLIA COVE CT Jun-17 8750 FM 1980 E Jun-17 8811 PINE SHORES DR	\$2,803.37 \$913.13 \$768.65	Jun-21 FM 1960 - BURGER KING Jun-21 FM 1960 - PANDA EXPRESS Jun-21 FM 1960 - MCDONAL DS	\$4,963.47 \$2,648.97 \$3,291.97
Jun-17 20411 SPOONWOOD DR Jun-17 8735 PINES PLACE DR - C Jun-17 7411 FM 1960 E	\$2,153.64 \$3,545.23 \$1,692.04	Jul-21 FM 1960 - 2594541 Aug-21 20214 ATASCOCITA LAKE - I Aug-21 6924 FM 1960 C	\$21,794.23 \$3,337.85 \$5,161.89
Jul-17 20323 SUNNY SHORES - I Jul-17 REPAIRED 7 COMMERCIAL METERS Jul-17 REPAIRED 5 COMMERCIAL METERS	\$1,118.25 \$2,794.00 \$577.50	Aug-21 6721 FM 1960 - C Jul-21 6300 FM 1960 - C Aug-21 8727 FM 1960 - C	\$3,075.58 \$1,148.58 \$1,867.67
May-17 MATERIALS FOR 16 VALVES Jul-17 INSTALLED INTERCONNECT VALVE Jul-17 7915 DEATON - I Aug-17 8018 PINE CUP DR	\$17,811.55 \$11,438.22 \$999.10	Sep-21 7130 FM 1960 - C Oct-21 19900 W LAKE HOUSTON - C Sep-21 19911 SWEETGUM FORET - C Sep-21 8123 17TH GREEN - I	\$1,019.78 \$5,678.55 \$4,143.90 \$1,870.59
Aug-17 20310 Arrow Cove Dr Sep-17 8323 REBAWOOD - C	\$955.98 \$1,036.75 \$10,216.71	Oct-21 7927 FM 1960 EAST - C Nov-21 7811 FM 1960 EAST - C	\$4,477.16 \$5,720.81
Sep-17 8026 SEVENTEENTH GREEN - I Sep-17 7807 CHERRY PLACE CT - C Oct-17 8930 SHORE VIEW - C	\$2,266.92 \$9,872.10 \$1,493.69	Nov-21 8114 REBAWOOD - I Nov-21 8110 REBAWOOD - C Ori-21 7041 FM 1980 F - C	\$1,692.97 \$1,055.27 \$1,963.92
Oct-17 8723 PINES PLACE - C Oct-17 8030 TWELFTH FAIRWAY - C Oct-17 20422 WOODSONG - C Oct-17 19811 PINE ECHO - C	\$2,539.85 \$3,143.95 \$1,668.37 \$7,316.28	Nov-21 KROGER - INSTALL VALVE Jan-22 8306 BUNKER BEND - I Jan-22 20015 SWEETGUM FOREST - C Jan-22 20014 A TASCOCITA I AKE - I	\$17,056.33 \$2,877.33 \$4,541.02 \$20,955.95
Oct-17 19611 PINE ECHO - C Oct-17 20510 PERRYOAK - C Jul-17 8300 FM 1960 METER Oct-17 8610 TMBER VIEW - C	\$7,316.28 \$1,507.52 \$9,362.10 \$2,079.00	Jan-22 20246 ATASCOCITA LAKE - I Feb-22 8323 LAUREL LEAF - I Feb-22 20246 ATASCOCITA LAKE - I Feb-22 7927 FM 1960 EAST - C	\$20,955.95 \$4,076.94 \$6,328.69 \$1,655.06
Oct-17 8610 I IMBER VIEW - C Oct-17 8410 BUNKER BEND - C Nov-17 20430 PERRYOAK-C Dec-17 KINGS PARKWAY - HYDRANT -	\$2,578.62 \$8,210.09 \$2,139.33	Feb-22 7927 FM 1900 EAST - C Feb-22 20515 RIVERSIDE PINES - I Mar-22 8538 ATASCOCITA LAKE - C Feb-22 8514 FM 1960 EAST - C	\$1,250.47 \$7,622.45
Oct-17 8410 BUNKER BEND - C Nov-17 20430 PERRYOAKC Dec-17 KINGS PARKWAY - HYDRANT Dec-17 ATASCA OAKS - HYDRANTS Dec-17 8423 REBAWOOD - C Dec-17 20419 ATASCOCITA SHORES Jan-18 81019 BERBAWOOD - C D	\$748.31 \$3,731.55 \$4,573.32 \$2,359.29	Feb. 22 20515 RIVERSIDE PINES - 1 Mar 22 8054 AT ATSOCRETE ALVAGE - C Mar 22 0007 ATASCA NILLAS - C Mar 22 7027 FM 1906 EAST - C Mar 22 7025 FM 1906 EAST - C	\$5,805.67 \$1,751.43 \$3,559.63
Jec-17 20419 ATASCOCITA SHORES Jan-18 8010 REBAWOOD - C Jan-18 ATASCA OAKS HYDRANT Jan-18 20015 LEGEND OAKS - C	\$3,666.96 \$605.33 \$3,448.57	M8f-22 /92/ FM 1960 EAST - C M8f-22 20278 IVY POINT CIRCLE - I M8f-22 20010 EIGHTEENTH FAIRWAY - I Apr-22 7435 FM 1960 FAST	\$1,655.06 \$1,052.55 \$2,332.24 \$3,796.83
Dec-17 20419 ATASCOCTA SHORES Jan-18 8010 REBAWOOD - C Jan-18 8010 REBAWOOD - C Jan-18 8020 REBAWOOD - C Jan-18 8725 REBAWOOD - C Jan-18 8725 REBAWOOD - C Feb-18 8118 PINE GREEN - C Feb-18 8003 SUMMIT PINES - C Mar-18 8735 RESS FACE - C Mar-18 8735 RESS FACE - C - C	\$2,375.25 \$3,106.23 \$2,019.63	Apr-22 7435 PM 1960 EAST Mar-22 2003 WOOD SONG - 1 Apr-22 8001 FM 1960 Apr-22 2022 74 TASCOCITA POINT - 1 Apr-22 1951 SANDY SHORE - C Apr-22 20319 ATASCOCITA SHORE - C	\$6,496.32 \$3,636.70 \$2,580.40
Mar-18 8338 ATASCOCITA LAKE WAY - C Mar-18 8731 PINES PLACE - C Apr-18 8214 SHOREGROVE - C Apr-18 20503 ATASCOCITA SHORES - C	\$4,431.94 \$3,431.57	Apr-22 19511 SANDY SHORE - C Apr-22 20319 ATASCOCTTA SHORE - C Apr-22 8107 REBAWOOD - C May-22 16 KINGS RIVER COURT - I May-22 7600 KINGS RIVER CIRLE - I	\$9,293.63 \$8,825.99 \$5,303.41 \$1,149.17 \$3,145.59
MBI-10 6/31 PINES PLACE - C Apr-18 2053 ATASCOCITA SHORES - C Apr-18 8019 REBAWOOD - C Apr-18 8331 LAUREL LEAF - C Apr-18 8391 EIGHTEENTH FARWAY - C	\$6,436.23 \$2,935.94 \$1,522.39 \$1,130.34	May-22 8134 TWELFTH FAIRWAY - C Jun-22 20004 PINEHURST BEND - I	\$9,969.80 \$3,075.90
Apr-18 20419 SPOONWOOD - C Apr-18 7814 TWELFTH FAIRWAY - C	\$3,145.69 \$4,227.35 \$3,541.21	Jun-22 8411 FM 1960 - C Jun-22 34 KINGS RIVER COURT - I	\$10,187.16 \$1,213.94 \$10,013.35
May-18 19520 PINEHURST TRAIL - C May-18 ATASCA OAKS;FM 1980-C May-18 20502 RIVERSIDE PINES - I Jun-18 20007 PINEHURST BEND - I	\$6,334.31 \$3,150.28 \$1,923.14	Jul-22 8406 ATASCOCITA LAKE WAY - C Aug-22 8602 FM 1960 - I Aug-22 7914 TWELFTH FAIRWAY - I Aug-22 8006 FM 1960 - C	\$6,765.95 \$1,437.32 \$2,174.74
Jun-18 8211 LAKE SHORE VILLA - I Jun-18 8710 FM 1980	\$2,164.48 \$1,868.61 \$4,686.21	Sep-22 8411 FM 1960 - C Sep-22 21010 KINGS RIVER PT - I	\$8,048.30 \$4,258.01 \$4,455.34
Jun-18 20263 ATASCOCITA SHORES - I Jun-18 8735 PINES PLACE - I Jun-18 8734 PINES PLACE - C Jun-18 8750 FM 1960 E	\$1,517.70 \$1,389.46 \$2,538.19	Sep-22 8009 FM 1960 - i Sep-22 19615 HURSTWOOD - C Jun-22 6920 FM 1960 - C Jun-22 8751 FM 1960 - C	\$4,202.40 \$3,526.51 \$8,048.30 \$21,423.63
Jun-18 8750 FM 1960 E Aug-18 20019 SWEETGUM FOREST - I Jul-18 8739 PINES PLACE - C Aug-18 8731 PINES PLACE - C	\$778.31 \$3,458.34 \$7,779.47 \$2,620.43	Jun-22 8751 FM 1960 - C Oct-22 19515 SANDY SHORE - I Oct-22 20218 ATASCOCITA SHORE - I Oct-22 6603 ATASCOCITA ROAD - C	\$21,423.63 \$1,343.22 \$4,351.92 \$4,633.36
Aug-18 8731 PINES PLACE - C Aug-18 20228 SUNNY SHORES - C Aug-18 20607 ATASCOCITA SHORES - C Aug-18 7806 PINE GREEN - C	\$2,620.43 \$4,672.74 \$1,502.12 \$2,125.90	Oct-22 6803 ATASCOCITA ROAD - C Oct-22 20014 ATASCA VILLAS - C Nov-22 19726 SWEETGUM FOREST - I Nov-22 20915 ATASCOCITA POINT - I	\$4,633.36 \$2,462.50 \$1,628.92 \$2,145.94
Aug-18 ATASCOCITA SHORES Aug-18 8306 BUNKER BEND - C Aug-18 20015 LEGEN OAKS - C	\$2,125.90 \$12,704.48 \$2,266.60 \$2,579.92	Nov-22 20519 ATASCOCITA SHORES - I Dec-22 8010 TWELFTH FAIRWAY - I Dec-22 8747 FM 1960 EAST - C	\$2,145.94 \$1,017.10 \$2,428.66 \$4,441.25
Sep-18 20327 ACAPULCO COVE - C	\$4,867.77 \$4,297.22	Dec-22 7807 BEAVER LAKE CT - I	\$2,716.81 \$1,202.89
Oct-18 8519 REBAWOOD - C Oct-18 20330 ATASCOCITA SHORES - I Oct-18 20320 ATSCOCITA SHORES - C	\$756.73 \$4,589.81 \$5,149.74 \$5,654.12	Jan-23 19726 SWEET FOREST - I Jan-23 20022 ATASCA VILLAS - C	\$1,562.41 \$1,155.88
Sep-18 8203 AMBER COVE - C Dec-18 18918 TOWN CENTER - C	\$3,281.84 \$8,337.57	GRAND TOTAL	\$636,895.52

HARRIS COUNTY MUNICIPAL UTILITY DISTRICT NO. 132 HISTORICAL MAJOR MAINTENANCE SUMMARY Expenses \$2000 and Over Jan-23

	WATER PLANT #1	
REPAIR	WATER PLANT#1	
DATE	DECORIDATION	COST
DATE	DESCRIPTION	COST
lun-15	REPLACED MERCOID SWITCH	\$975.87
	REPLACED AIR LINE	\$600.49
	INSTALLED WELL LOANER MOTOR	\$1,320,23
	REPAIRED WELL 1	\$53,468,64
Jun-16	REPLACED 12" CHECK VALVE	\$3,424,14
Sep-16	CLEAN GST 1	\$15,892,56
Sep-16	REPAIRED ATS	\$4,949.32
Aug-17	CLEANED THE GST	\$4,770.49
Sep-17	CLEANED GST AND HPT	\$6,234.49
Aug-17	REPLACED BP CONTACTS & WP2	\$6,923.54
Sep-17	REPLACED WELL MOTOR	\$42,445.70
Dec-17	CLEANED GST 1, HPT 1 AND 3	\$3,054.39
Jun-18	CLEANED GST 2	\$5,101.70
Aug-18	REPLACED AIR COMPRESSOR BELT	\$2,257.20
Dec-18	REPLACED SOFT START	\$10,621.02
Jan-19	REPAIRED WELL MOTOR	\$29,801.20
Jan-19	REPAIRED WELL MOTOR	\$29,801.20
Jun-19	REPLACED BLEACH PUMP	\$2,400.00
Jul-19	INSTALLED BACKUP BLEACH PUMP	\$2,400.00
Aug-19	REPLACED SOIL FROM BLEACH LEAK	\$2,453.95
Oct-19	CALIBRATE PLC	\$2,878.74
May-20	REPAIR BP 4	\$17,385.50
	REPAIR GENERATOR EXHAUST	\$3,755.30
	GENERATOR RENTAL	\$9,026.56
	PRESSURE WASH AND CLEAN	\$3,244.13
	REPAIRED THE GATE	\$3,003.00
	REPLACED AIR LINES	\$3,410.00
	TOTAL	\$271,599.36

	WATER PLANT #2	
REPAIR DATE	DESCRIPTION	COST
DATE	DESCRIPTION	COST
Jun-15 REF	PLACED BOOSTER PUMP 2 BREAKER	\$5,977.91
Aug-15 REF	PLACED WELL MOTOR	\$32,302.60
	PAIRED WELL METER	\$4,364.80
Feb-16 REF	PAIRED BOOSTER PUMP MOTOR 1	\$4,199.53
Nov-15 REP	PLACED GENERATOR TRANSFER SWITCH	\$18,063.27
Dec-16 REF	PAIRED BP MOTOR 3	\$5,696.21
	NSTALLED BP MOTOR 1	\$3,631.57
	CTORED AND CLEANED GST	\$3,995.07
	CHASED CONTROL TRANSFORMER	\$4,790.72
	PLACED BOOSTER PUMP 3 STARTER	\$4,232.10
	PLACED BP MOTOR 1	\$5,992.59
Sep-18 REF		\$5,041.69
	PLACED 12" GATE VALVE	\$3,749.19
Feb-19 PUF	RCHASED AIR RELEASE VALVE	\$2,490.40
Mar-19 GLE	ANED GST 2	\$4,950.00
Jun-19 REF	PLACED BLEACH PUMP	\$2,400.00
Jul-19 INS	TALLED BACKUP BLEACH PUMP	\$2,400.00
Feb-20 REF	PAIR AIR RELEASE VALVE	\$3,462.13
Mar-20 INS	TALL SURGE PROTECTION	\$2,964.07
Mar-20 REF	PLACED GST LEVEL GAUGE	\$3,365.61
Sep-21 REF	PLACED GATE VALVE BOLTS BP2	\$2,066.60
Apr-22 REP	PLACED BOOSTER PUMP 2	\$34,199.04
May-22 REF	PLACED AIR RELEASE VALVE	\$6,532.09
Aug-22 REF	PAIRED GENERATOR	\$2,701.60
TOT	ΓAL	\$169,568.79

	LIFT STATION #1			
REPAIR				
DATE	DESCRIPTION	COST		
Apr-16 DERAGG	ED LIFT PUMPS	\$2,080.85		
Jul-16 CLEANEI	D LIFT STATION	\$28,429.56		
Jun-16 PURCHA	SE LIFT PUMPS	\$85,987.55		
Sep-16 REPLACE	ED BREAKERS AND OVERLOADS	\$6,292.44		
Aug-17 CLEANEI	LIFT STATION AFTER HURRICANE	\$9,682.83		
Sep-17 REPLACE	ED VENT	\$2,133.56		
Oct-18 CLEANEI	D LIFT STATION	\$5,459.65		
Oct-18 INSTALL	ED CONTROL PANEL EXHAUST FAN	\$2,303.94		
Nov-18 REPAIRE	D RAILS	\$2,661.12		
Nov-18 INSTALL	ED SOFT START	\$2,792,44		
Jan-19 REPAIRE		\$17,500.57		
Apr-19 REPAIRE	D LP 1	\$18,168,47		
	D GREASE FROM LIFT STATION	\$25,808.13		
	RAGS FROM LP3	\$1,278.65		
Aug-19 CLEANEI	D GREASE FROM LIFT STATION	\$13,191.49		
Aug-19 REPLACI	ED LP3 CONTACTS	\$1,722.82		
Dec-19 REPAIRE	D LP2 CHECK VALVE	\$2,761.35		
Dec-19 ADDITIO	NAL LS CLEANING	\$6,068.09		
Apr-20 PURCHA	SED/INSTALLED MIXERS	\$22,241.95		
Aug-20 REPAIRE		\$24,109.38		
	ED RENTAL GENERATOR	\$10,441.80		
Nov-20 CLEANER		\$8,764.38		
Apr-21 GENERA		\$15,552.90		
May-21 GENERA		\$8,023.40		
Jun-21 GENERA		\$3,285.34		
Mar-21 GENERA		\$8,023.40		
	ED NEW VFD LP 3	\$5,473.63		
Jul-21 CLEANE		\$9,270.77		
Aug-21 GENERA		\$8,023.40		
	D AND REPAIRED GUIDE RAILS	\$2,750.00		
Sep-21 GENERA		\$4,217.95		
Sep-21 CLEANEI		\$6,050.84		
	ED CHECK VALVE 1	\$5,678.55		
Oct-21 GENERA		\$4,217.96		
Nov-21 GENERA		\$2,367.19		
Nov-21 REBUILT		\$33,643.72 \$4.011.70		
Oct-21 GENERA				
Jul-22 PURCHA	SED TRACK MATS	\$6,628.60 \$2,899.34		
Jun-22 PULL AN		\$2,899.34 \$8.849.39		
	AND CLEAN LIFT PUMP 2	\$3,802.49		
TOTAL		\$442,651.59		

	LIFT STATION #2	
REPAIR		
DATE	DESCRIPTION	COST
Apr-18 REP	LACED ATS	\$5,081.63
Jun-18 REP	LACED LP3	\$12,164.02
Jun-18 CLE	ANED LIFT STATION	\$2,246.24
Sep-18 REP	LACED GENERATOR	\$37,950.00
May-19 CLE	ANED LIFT STATION	\$2,020.88
Mar-22 REP	LACED HYDRO RANGER	\$3,583.75
TOT	AL	\$57,441.89

LIFT STATION #3			
REPAIR			
DATE DESCRIPTION	COST		
Nov-15 REPAIRED LP1	\$5,357.65		
Apr-18 REPLACED ATS	\$5,081.63		
Sep-18 REPLACED GENERATOR	\$37,950.00		
Jan-19 REPLACED FLOODED EQUIPMENT	\$8,500.00		
TOTAL	\$56,889.28		

MORNES COST MORNES COST MORNES COST MORNIS MORNIS MORNIS COST MORNIS MORNIS COST MORNIS MORNIS MORNIS MORNIS COST MORNIS MO		WATER LINE REPAIRS		Mar-19 19511 SHOREVIEW - I	\$2,347.55
June 19 19 19 19 19 19 19 19		ADDRESS	COST	Jan-19 20515 RIVERSIDE PINES - C	\$2,197.77
### STATE CALLED STATE STATES AND ADMINISTRATION OF THE PROPERTY OF THE PROPER				Apr-19 8343 ATASCOCITA LAKE WAY - I	\$5,779.41
Au-19 2007 ALCHE METT. C	Jun-15 PIN	NE ECHO; PINE SHORES - C	\$4,643.85	May-19 8303 ACAPULCO COVE - I	\$2,789.52
### 1988 SAME PROPERTY OF COLUMN COLU	Jun-15 780 Jun-15 204	03 LAKE MIST - C 422 PERRYOAK - C	\$57,350.34	May-19 DISTRICT AREA - METER TESTING Jun-19 7711 PINE CUP -C	\$12,111.00
### 14 ### 15 ### 15 ### 16 ###	Jun-15 820	03 MAGNOLIA GLEN - I	\$2,861.71	Jun-19 8019 SEVENTEENTH GREEN - C	\$8,023.69
Mon-19 May AT ADDICATE I AVENUE AND A STANDARD PROPERTY OF THE	Jul-15 203	339 ATASCOCITA SHORES - C	\$6,434.08	Jul-19 7525 FM 1960 - I	\$2,832.29
Sec. 1987 Price Price Price Sec.	Mar-15 840	06 ATASCOCITA LAKE WAY - C	\$2,491.30	Jul-19 KINGS PARKWAY FV - C	\$2,641.50
0-19 2009 ATRISCOCTIA JAMES 10-19 2009 ATRISCOCTIA JAMES 10-19 2009 ATRISCOCTIA SERVERS 10-19	Oct-15 77	10 HURST FOREST - C	\$4,325.73	Sep-19 8603 PINES PLACE - C	\$5,173.78
Col-19 Dec FOLD - G	Oct-15 202	206 ATASCOCITA LAKE	\$1,366.75	Oct-19 8026 TWEFLTH FAIRWAY - C	\$4,164.82
De-19 2000 ATRIBUTION PROPERS - C	Oct-15 205	543 ATASCOCITA SHORES - C	\$3,394.63	Oct-19 PINE ECHO - C	\$2,893.00
De-15 2007 M 1900 E-5	Sep-15 203	310 SPOONWOOD - C	\$3,661.83 \$11,368.97	Dec-19 19514 SANDY SHORE - C	\$8,828.37 \$3,340.57
De-15 Inc. 20 APPLIEFT FARRWAY - C S227.55	Oct-15 630	00 FM 1960 EAST	\$5,442.06	Dec-19 20123 SUNN Y SHORES - C	\$4,088.15
De-15 1920 AUTUMN CREEK - C	Oct-15 802	22 TWELFTH FAIRWAY - C	\$12,269.95	Jan-20 20415 WOODSONG - I	\$2,375.39
No-19 2000 LECEND CHARCE C No-19 2000 LECEND SHORER C No-19 2000 ALTER CONTROL SHORES C No-19 2000 ALTER CHARCE SHORES C No-19 2000 ALTER CHARCE SHORES C No-19 200 ALTER CHARCE SHORES C NO-19	Oct-15 195	523 AUTUMN CREEK - C	\$5,227.53	Jan-20 7503 KINGS RIVER - C	\$3,475.19
No-15 2007 SECRETION CONTROL	Nov-15 200	006 LEGEND OAK - C	\$4,049.35	Feb-20 8015 SEVENTEENTH GREEN - C	\$8,899.16
Nov-18 000 PRES PRICES 1	Dec-15 201	115 ATASCOCITA SHORES - I	\$6,256.40 \$4,903.00	Jan-20 8318 BUNKER BEND - C Dec-19 20266 IVY POINT - C	\$3,834.88 \$3,246.32
Fig. 16 BOST HARST FOREST C	Nov-15 860	02 PINE SHORES - I	\$2,102.09	Mar-20 20220 ATASCOCITA SHORES - C	\$2,887.00
Jan-16 BIST SWEETGUIR FOREST - C Jan-18 BIST SWEETGUIR FOREST - C JAN-19	Feb-16 800	03 HURST FOREST - C	\$4,834.19	Apr-20 8114 PINE GREEN - c	\$3,466.05
Decis Stol PM 1990 EAST - G Mar-19 20315 ASBURY SHORES - C Mar-19 2000 PMR-HJRST PLACE - C JAM-19 19 19 19 19 19 19 19 19 19 19 19 19 1	Jan-16 195	511 SWEETGUM FOREST - C	\$2,225.98	May-20 19510 SWEETGUM FOREST - C	\$3,317.36
Mar-16 19919 CAMBLE ONK - C \$3.04.20	Dec-15 830	00 FM 1960 EAST - C	\$2,444.82	May-20 20119 ATASCOCITA SHORES - I	\$3,768.72
May-16 20033 ATASCA CARS FY - C	Mar-16 196 Mar-16 203	619 GAMBLE OAK - C 315A SUNNY SHORES - C	\$3,442.58 \$3,048.30	Júl-20 20246 ATASCOCITA LAKE - C Aug-20 19710 SWEET FOREST - I	\$3,052.98 \$3,219.16
Jun-16 9202 PREVIOUR COLE - S. 58.52.515 Jul-16 1902 SEVENTEENTH GREEN - C. S. 20.99.027 Jul-16 1903 MAGNOLIA BEND - C. S. 20.99.027 Jul-17 1903 M	May-16 AT May-16 203	ASCA OAKS FV - C 323 ATASCOCITA SHORES - C	\$2,986.82 \$3,146.90	Aug-20 21102 ATASCOCITA PINES - C Aug-20 20510 RIVERSIDE PINES - C	\$3,048.76 \$2,261.27
May-16 P315 LAKE MIST COURT - 1	Jun-16 820	02 ARROW COVE - C	\$5,925.15	Aug-20 19298 W LAKE HOUSTON - I	\$3,330.52
Jul-16 19927 AUTUMN CREEK - C	May-16 781	15 LAKE MIST COURT - I	\$6,193.83	Sep-20 20338 ATASCOCITA SHORES - C	\$9,314.38
0c+19 02947 ACAPULCO COVE - C	Jul-16 196	623 AUTUMN CREEK - C	\$7,138.91	Sep-20 20518 FOREST STREAM - C	\$9,852.50
Och-16 8010 PMETH FARRWAY-C 33.403.00 Och-20 8300 FM 1980 - C \$3.403.00 Och-20 8100 FM 1980 - C \$3.403.00 Och-20 8100 FM 1980 - C \$3.403.00 Och-20 8100 FM 1980 Och-20 FM 1980 Och-20 810 FM 1980 EAST - C \$3.5151.75 Dec-16 2033 FACPULCO COVE - C \$3.633.77 Och-16 2033 FACPULCO COVE - C \$3.633.77 Och-16 2033 FACPULCO COVE - C \$3.633.77 Dec-16 2033 FACPULCO COVE - C \$3.633.77 Dec-16 2033 FM 1980 EAST - C \$3.5351.75 Dec-16 2033 FM 1980 EAST - C \$3.5351.75 Dec-16 2033 FM 1980 EAST - C \$3.633.77 Dec-16 2033 FM 1980 EAST - C \$3.633.77 Dec-16 2035 FM 1980 EAST - C \$3.633.77 Dec-16 2036 FM 1980 EAST - C \$3.635.77 Dec-16 2036 FM 1980 EAST - C \$3.	Oct-16 203	347 ACAPULCO COVE - C	\$3,782.50	Oct-20 19818 SWEETGUM FOREST - C	\$4,106.41
Nov-16 9916 SVETECHMP (PORST - C \$2,748.21 \$2,946.22 \$2,946.22 \$2,946.22 \$2,946.23 \$2,946.23 \$2,946.24 \$2,94	Oct-16 201 Oct-16 672	103 MAGNOLIA BEND - C 25 ATASCOCITA ROAD - C	\$3,567.03 \$3,655.78	Oct-20 8002 TWELFTH FAIRWAY - I Oct-20 8300 FM 1960 - C	\$2,493.66 \$2,290.03
Nov-16 6826 FM 1990 EAST - C	Nov-16 811	11 PINE GREEN - C	\$2,094.02	Nov-20 8311 ATASCOCITA LAKE - I	\$3,494.13
Dec-16 20031 ALPRICE COVER- C	Nov-16 662	26 FM 1960 EAST - C	\$3,515.75	Jan-21 20110 ATASCOCITA LAKE - I	\$2,994.38
Dec-16 7501 FM 1980 EAST - C	Dec-16 203	331 ACAPULCO COVE - C	\$4,653.77	Mar-21 7625 FM 1960 E - I	\$3,101.73
Mar-17 8319 LAUREL LEAF - C \$4,390.59 Apr-21 7214 FM 1960 \$15,726.20 Mar-17 2010 FAWN HOLLOW - C \$2,765.99 Apr-21 FM 1960 \$15,726.20 Mar-17 2010 FAWN HOLLOW - C \$2,341.45 Mar-17 2010 FAWN HOLLOW - C \$2,341.45 Mar-17 2010 FAWN HOLLOW - C \$2,050.30 Mar-17 2010 FAWN HOLLOW - C \$2,050.30 Mar-17 2010 FAWN HOLLOW - C \$3,075.22 Mar-17 2035 ACAPULCO COVE - I \$2,266.13 May-17 2035 ACAPULCO COVE - I \$2,268.13 May-17 8321 AUREL LEAF - C \$3,265.29 May-17 7815 Magnolia Cove C \$3,052.29 May-17 8321 AUREL LEAF - C \$3,052.29 May-17 8321 AUREL PROPERTY - C \$3,052.29 May-17 8321 AUREL PROPERTY - C \$3,052.29 May-17 8321 AUREL PROPERTY - C \$3,052.29 May-17 MARTALLES FOR 16 VALVES \$17,054.33 May-17 MARTALLES FOR 16 VALVES \$17,054.33 May-17 MARTALLED INTERCONNECT VALVE \$11,438.22 May-17 MARTALLED INTERCONNECT VALVE \$1,438.22 May-17 MARTALLAR VALVE MARTALLAR VALVE May-17 MARTALLAR VALVE MARTALLAR VALVE MARTALLAR VALVE May-17 MARTALLAR VALVE MARTALLAR VALV	Dec-16 750	01 FM 1960 EAST - C	\$23,597.73	Mar-21 8215 AMBER COVE - C	\$4,616.04
Mar-17 8739 PINES PILACE - C	Jan-17 202	266 IVY POINT - C	\$2,705.39	Apr-21 FM 1960	\$15,726.20
May-17 20335 ACAPULCO COVE - 1 \$2,286.19 May-17 20335 ACAPULCO COVE - 1 \$2,286.19 May-17 20335 ACAPULCO COVE - 1 \$2,803.37 S4,991-78 20325 ALTA PACCOCTA LAKE - 1 \$3,337.85 May-17 7815 Magnolia Cove Ct \$2,803.37 Aug-21 20214 ATASCOCTA LAKE - 1 \$3,337.85 May-17 7815 Magnolia Cove Ct \$2,803.37 Aug-21 20214 P1 1800 - C \$3,075.38 May-17 MATSHALLS FOR 18 VALVES \$17.811.55 S2,794.00 May-17 INSTALLED INTERCONNECT VALVE \$11,438.22 Cock-17 1800 F1 May-17 MATSHALLED 16-INCH INSTA-VALVE 7251 F1 M1900 \$8,627.16 May-17 INSTALLED 16-INCH INSTA-VALVE 7251 F1 M1900 \$8,627.1	Mar-17 873	39 PINES PLACE - C	\$6,007.08	May-21 19211 W LAKE HOUSTON	\$10,233.38
May-17 7815 Magnolia Cove Ct	May-17 203	335 ACAPULCO COVE - I	\$2,286.13	Jul-21 7711 LAGO VISTA - C	\$3,852.26
Jun-17 20411 Spoonwood Dr Jul-17 REPAIRLO T COMMERCIAL METERS \$2,794.00 May-17 MATERIALS FOR 16 VALVES \$17,811:55 May-17 MATERIALS FOR 16 VALVES \$17,811:16 May-17 MATERIALS FOR 16 VALVES \$1,822.65 May-17 MATERIAL FOR 16 VALVES \$1,822.65 MAY-17 MATERIAL FOR 16 VALVES \$1,822.65 MAY-17 MATERIAL	May-17 78	15 Magnolia Cove Ct	\$2,803.37	Aug-21 6924 FM 1960 C	\$5,161.89
Jul-17 INSTALLED INTERCONNECT VALVE	Jun-17 204	411 Spoonwood Dr	\$2,153.64 \$2,794.00	May-21 7811 LAKE MIST - C Oct-21 19300 W LAKE HOUSTON - C	\$24,526.57
May-17 NSTALLED 1e:NCH NISTA-JALVE 751 FM 1960 \$8,627.16 Nov-21 KROGER - INSTALLVAUE \$17,056.33 Jun-17 NSTALLED 1e:NCH NISTA-JALVE 751 FM 1960 \$37,291.88 Jan-22 20016 SWEETGUM FOREST - C \$4,541.02 Sep-17 8026 SEVENTEENTH GREEN - I \$2,266.92 Sep-17 8026 CHERN PLACE CT - C \$3,935.21 Sep-17 8026 CHERN PLACE CT - C \$3,935.21 Sep-17 8026 CHERN PLACE CT - C \$3,935.25 Sep-18 8026 CHERN PLACE CT - C \$3,935.25 Sep-18 8026 CHERN PLACE CT - C \$3,035.25 Sep-18	Jul-17 INS	STALLED INTERCONNECT VALVE	\$11,438.22	Oct-21 7927 FM 1960 EAST - C	\$4,477.16
Jun-17 INSTALLED 2 IRR SHORT TAP AND METER	May-17 INS	STALLED 16-INCH VALVE 7351 FM 1960	\$8,627.16	Nov-21 KROGER - INSTALL VALVE	\$17,056.33
Sep-17 8026 SEVENTEENTH GREEN S2 266.92 Feb-22 8323 AUREL LEAF \$4.076.94 Sep-17 807 CHERRY PLACE CT - C \$3.876.12 Feb-22 2024 ATASCOCITA LAKE - C \$1.65.06 Say 73.16.28 Feb-22 7227 FM 1960 EAST - C \$1.65.06 Feb-22 7927 FM 1960 EAST - C \$1.25.04 Feb-22 7927 FM 1960 EAST - C \$1.25.04 Feb-22 70.11 Feb-22 8514 FM 1960 EAST - C \$1.25.04 Feb-22 70.11 Feb-22 8514 FM 1960 EAST - C \$1.25.04 Feb-22 70.11 Feb-22 8514 FM 1960 EAST - C \$1.25.05 Feb-22 7927 FM 1960 EAST - C \$1.25.05 Feb-12 7927 FM 19	Jun-17 INS	STALLED 2' IRR SHORT TAP AND METER	\$3,000.00	Jan-22 20015 SWEETGUM FOREST - C	\$4,541.02
May-17 8619 PINES PLACE - C	Sep-17 802	26 SEVENTEENTH GREEN - I	\$2,266.92	Feb-22 8323 LAUREL LEAF - I	\$4,076.94
Cet-17 8610 TIMBER VIEW - C \$2,079.00	May-17 86	19 PINES PLACE - C	\$2,353.85	Feb-22 7927 FM 1960 EAST - C	\$1,655.06
Oct-17 8030 TWELFTH FAIRWAY - C	Oct-17 861	10 TIMBER VIEW - C	\$2,079.00	Feb-22 8514 FM 1960 EAST - C	\$7,622.45 \$9,852.67
Dec-17 8423 REBAWOOD - C \$4,573.32 Dec-17 8423 REBAWOOD - C \$2,539.85 Dec-17 20419 ATASCOCITA SHORES \$2,398.29 Apr-22 20403 WOODSONG CURT - I \$6,496.32 Apr-22 20017 POINT - I \$2,580.40 Apr-22 20927 ATASCOCITA POINT - I \$2,580.40 Apr-22 20937 ATASCOCITA POINT - I \$2,580.40 Apr-22 20937 ATASCOCITA SHORE - C \$3,3106.23 Apr-22 20319 ATASCOCITA SHORE - C \$3,235.25 Apr-22 8107 REBAWOOD - C \$3,235.25 Apr-22 8107 REBAWOOD - C \$3,235.25 Apr-22 20319 ATASCOCITA SHORE - C \$3,243.19 Apr-18 8726 TIMBER VIEW - C \$4,431.94 Apr-18 814 SHOREGROWE - C \$4,431.94 Apr-18 814 SHOREGROWE - C \$3,804.99 Jun-22 8117 REBAWOOD - C \$3,968.80 Jun-22 8117 REBAWOOD - C \$3,968.80 Jun-22 8117 REPAWOOD - C \$3,941.80 Jun-22 8117 REPAWOOD - C \$3,145.69 Jun-22 8751 FM 1960 - C \$10,187.16 Apr-18 20419 SPOONWOOD - C \$3,343.41 Apr-18 20419 SPOONWOOD - C \$3,343.41 Apr-18 20419 SPOONWOOD - C \$3,343.11 Apr-18 20419 SPOONWOOD - C \$3,445.69 Jun-22 8751 FM 1960 - C \$10,187.35 Apr-18 20520 PINEHURST TRAIL - C \$3,343.11 Apr-18 20520 PINEHURST TRAIL - C \$3,343.11 Apr-18 20520 PINEHURST TRAIL - C \$3,343.11 Apr-18 20503 ATASCOCITA SHORES - C \$4,633.36 Apr-18 20503 ATASCOCITA SHORES - C \$4,685.21 Jun-22 8009 FM 1960 - C \$3,405.30 Apr-18 20503 ATASCOCITA SHORES - C \$4,672.74 Cet-22 6003 ATASCOCITA SHORES - C \$4,672.74 Cet-22 6003 ATASCOCITA SHORES - C \$4,672.74 Cet-22 6003 ATASCOCITA POINT - I \$2,145.86 Cet-22 20114 ATASCO APR-18 2003 ATASCOCITA SHORES - C \$4,672.74 Cet-22 6003 ATASCOCITA POINT - I \$2,425.60 Cet-22 20014 ATASCOCITA POINT - I \$2,425.60 Cet-22 20014 ATASCOCITA POINT - I \$2,425.60 Cet-2	Oct-17 803	30 TWELFTH FAIRWAY - C	\$3,143.95	Mar-22 6811 ATASCOCITA ROAD - I	\$3,559.63
Dec-17 20419 ATASCOCITA SHORES \$2,359.29 Apr-22 8001 FM 1960 \$3,636.70 Apr-18 2010 REBAWOOD c \$3,666.96 Apr-22 2027 ATASCOCITA POINT -1 \$2,580.40 Apr-22 19511 SANDY SHORE - C \$2,293.63 Apr-22 19511 SANDY SHORE - C \$3,237.525 May-22 7603 KINGS RIVER CIRLE - I \$3,145.59 May-22 7603 KINGS RIVER CIRLE - I \$3,145.59 May-18 1951 SENDY - C \$3,4431.94 May-22 19514 TMEHTH FAIRWAY - C \$3,968.80 May-18 1951 SENDY - C \$3,145.69 Jun-22 20004 PINEHURST BEND - I \$3,075.90 Jun-22 20004 PINEHURST TRAIL - C \$3,341.57 Jun-22 20004 PINEHURST TRAIL - C \$3,341.57 Jun-22 20004 PINEHURST TRAIL - C \$3,341.21 Aug-22 20004 PINEHURST TRAIL - C \$3,341.57 Aug-22 20006 PINEHURST TRAIL - C \$3,341.57 Jun-18 20007 PINEHURST BEND - I \$2,164.48 Sep-22 21010 KINGS RIVER PT - I \$4,455.34 Sep-22 21010 KINGS RIVER PT - I \$4,455.34 Sep-22 28006 PM 1960 - C \$3,252.51 Jun-18 20007 PINEHURST BEND - I \$3,456.23 Jun-22 8751 FM 1960 - C \$4,633.60 Jun-22 8751 FM 1960 - C \$4,	Dec-17 842	23 REBAWOOD - C	\$4,573.32	Apr-22 7435 FM 1960 EAST	\$3,796.83
Jan-18 20015 LEGEND OAKS - C \$1,313.40 Feb-18 8108 PINE GREEN - C \$3,106.23 Feb-18 8603 SUMMIT PINES - C \$2,019.63 Apr-22 20107 REBRAWOOD - C \$3,303.41 Apr-22 20107 REBRAWOOD - C \$3,303.41 Apr-22 8107 REBRAWOOD - C \$3,303.41 Apr-22 8107 REBRAWOOD - C \$3,303.41 Apr-18 8038 ATASCOCITA LAKE WAY - C \$4,431.94 Apr-18 8038 ATASCOCITA LAKE WAY - C \$4,431.94 Apr-18 8019 REBAWOOD - C \$2,935.94 Apr-18 20419 SPOONWOOD - C \$3,145.69 Apr-18 20419 SPOONWOOD - C \$3,145.69 Apr-18 8014 PINE CUP - C \$3,541.21 Apr-18 8014 PINE CUP - C \$3,541.21 Aug-12 8029 PINEHURST TRAIL - C \$3,343.11 Aug-12 8029 PINEHURST TRAIL - C \$3,343.11 Aug-18 8014 PINE CUP - C \$3,455.34 Aug-18 8014 PINE CUP - C \$3,455.34 Aug-18 18014 PINE CUP - C \$3,455.34 Aug-18 18016 PINE GREEN C \$4,683.36 Aug-18 20019 SWEETGUM FORES - C \$4,683.36 Aug-18 20019 SWEETGUM FORES - C \$4,672.74 Aug-18 2003 ATASCOCITA SHORES - C \$4,672.74 Aug-18 1806 PINE GREEN - C \$4,672.74 Aug-18 1806 PINE GREEN - C \$4,672.74 Aug-18 1806 PINE GREEN - C \$4,672.74 Aug-18 2003 BUNKER BEND - C \$4,683.64 Aug-18 1806 BUNKER BEND - C \$4,297.22 Aug-18 2003 BUNKER BEND - C \$4,297.22 Sep-18 2037 AGAPULCO COVE - C \$4,887.77 Sep-18 2030 ATASCOCITA SHORES - C \$4,481.54 Aug-18 2003 BUNKER BEND - C \$4,599.81 Cuc-18 20330 ATASCOCITA SHORES - C \$4,597.22 Cuc-18 20330 ATASCOCITA SHORES - C \$4,599.81 Cuc-18 20330 ATASCOCITA SHORES - C \$4,599	Dec-17 204 Jan-18 801	419 ATASCOCITA SHORES 10 REBAWOOD - C	\$2,359.29 \$3,666.96	Apr-22 8001 FM 1960 Apr-22 20927 ATASCOCITA POINT - I	\$3,636.70 \$2,580.40
Jan-18 8728 TIMBER VIEW - C \$2,375.25 May-12 833 ATASCOCITA LAKE WAY - C \$4,431.94 Apr-18 8019 REBAWOOD - C \$2,935.94 Apr-18 8019 REBAWOOD - C \$2,935.94 Apr-18 714 SPOONWOOD - C \$3,145.69 Apr-18 714 TWELFTH FAIRWAY - C \$4,227.35 Apr-18 714 TWELFTH FAIRWAY - C \$4,227.35 Apr-18 19520 PINEHURST TRAIL - C \$5,341.21 May-12 8101 FINE CUP - C \$5,341.21 May-18 8101 FINE CUP - C \$5,341.21 May-18 8101 FINE CUP - C \$5,341.21 May-18 19520 PINEHURST TRAIL - C \$6,334.31 May-18 19520 PINEHURST TRAIL - C \$6,334.31 May-18 19520 PINEHURST TRAIL - C \$3,431.57 May-18 19520 PINEHURST TRAIL - C \$3,431.57 May-18 19520 PINEHURST TRAIL - C \$3,431.57 May-18 8731 PINES PLACE - C \$3,431.57 Jun-18 20007 PINEHURST BEND - I \$2,164.48 May-18 20007 PINEHURST BEND - I \$4,455.34 Mar-18 20007 PINEHURST BEND - I \$4,455.34 May-18 20009 SA TASCOCITA SHORES - C \$6,436.23 Jun-18 20009 SA TASCOCITA SHORES - C \$6,436.23 Jun-18 8739 PINES PLACE - C \$7,779.47 Cot-12 6603 TASCOCITA SHORE - C \$4,633.36 Aug-18 20019 SWEETGUM FOREST - I \$4,851.92 Jul-18 8739 PINES PLACE - C \$6,779.47 Cot-12 6603 TASCOCITA SHORE - C \$4,633.36 Aug-18 20012 SUBNINY SHORES - C \$6,779.47 Cot-12 6603 TASCOCITA SHORE - I \$2,145.94 Aug-18 ATASCOCITA SHORES \$1,2704.48 Dec-2 28 747 FM 1960 C \$4,633.36 Cot-2 22 20014 ATASCO VILLAS - C \$2,462.50 Cot-2 22 20014 ATASCO V	Jan-18 200 Feb-18 811	015 LEGEND OAKS - C 18 PINE GREEN - C	\$1,313.40 \$3,106.23	Apr-22 19511 SANDY SHORE - C Apr-22 20319 ATASCOCITA SHORE - C	\$9,293.63 \$8,825.99
Apr-18 8214 SHOREGROVE - C \$8,804.99 Jun-22 20004 PINEHURST BEND - I \$3,075.90 Apr-18 8019 REBAWOOD - C \$2,935.94 Jun-22 8751 FM 1960 - C \$10,187.16 Apr-18 20419 SPOONWOOD - C \$3,145.69 Jun-22 8751 FM 1960 - C \$10,187.16 Apr-18 20419 SPOONWOOD - C \$3,2427.35 Jun-22 88751 FM 1960 - C \$10,187.16 Apr-18 20419 SPOONWOOD - C \$3,541.21 Aug-22 2734 TWELFTH FAIRWAY - C \$3,541.21 Aug-22 2004 PINEFURST TRAIL - C \$3,343.11 Aug-22 2005 FM 1960 - C \$8,043.30 Aug-18 8731 PINES PILACE - C \$3,431.57 Sep-22 1910 KINGS RIVER PT - I \$4,455.34 Sep-22 2009 FM 1960 - C \$3,420.24 Jun-18 8700 FM 1960 - C \$3,420.24 Jun-18 8710 FM 1960 \$4,686.21 Jun-22 82009 FM 1960 - C \$2,1425.34 Jun-22 82009 FM 1960 - C \$	Jan-18 872	26 TIMBER VIEW - C	\$2,375.25	May-22 7603 KINGS RIVER CIRLE - I	\$3,145.59
Apr-18 20419 SPOONWOOD - C	Apr-18 821	14 SHOREGROVE - C	\$8,804.99	Jun-22 20004 PINEHURST BEND - I	\$3,075.90
May-18 8014 PINE CUP - C \$3,541.21 Aug-22 7914 TWELFTH FAIRWAY - I \$2,174.74 Aug-21 8022 PINEHURST TRAIL - C \$6,334.31 Aug-22 80 PINEHURST TRAIL - C \$6,334.31 Aug-22 80 PINEHURST TRAIL - C \$3,415.75 Sep-22 21016 KINGS RIVER PT - I \$4,455.34 Sep-22 1900 FM 1960 - C \$3,455.34 Sep-22 8000 FM 1960 - C \$3,526.51 Jun-18 20007 PINEHURST BEND - I \$2,164.48 Sep-22 8000 FM 1960 - C \$4,202.40 Jun-28 8716 FM 1960 - C \$4,002.40 Jun-28 8716 FM 1960 - C \$2,142.63 Aug-18 20019 SWEETGUM FOREST - I \$3,458.34 Cut-22 20718 ATASCOCITA SHORES - C \$4,672.74 Cut-22 6603 ATASCOCITA ROAD - C \$4,633.36 Aug-18 20228 SUNNY SHORES - C \$4,672.74 Cut-22 20014 ATASCO VITA POINT - I \$2,145.84 Aug-18 1806 BUNKER BEND - C \$2,266.60 S1,704.48 Dec-22 8010 TWELFTH FAIRWAY - I \$2,426.66 Aug-18 2003 BUNKER BEND - C \$2,266.60 S2,279.92 Dec-22 8747 FM 1960 C BAST - C \$4,441.25 Aug-18 2003 BUNKER BEND - C \$3,289.21 S2,716.81	Apr-18 204	419 SPOONWOOD - C	\$3,145.69	Jun-22 8751 FM 1960 - C	\$10,013.35
May-18 ATASCA OAKS:FM 1960-C \$3,150.28 Sep-22 21010 KINOS RIVER PT-1 \$4,455.34 S4,455.34 S4,445.34 S	May-18 80° May-18 195	14 PINE CUP - C 520 PINEHURST TRAIL - C	\$3,541.21 \$6,334.31	Aug-22 7914 TWELFTH FAIRWAY - I Aug-22 8006 FM 1960 - C	\$2,174.74 \$8,048.30
Jun-18 8710 FM 1960	May-18 AT Mar-18 873	ASCA OAKS;FM 1960-C 31 PINES PLACE - C	\$3,150.28 \$3,431.57	Sep-22 21010 KINGS RIVER PT - I Sep-22 19615 HURSTWOOD - C	\$4,455.34 \$3,526.51
Aug-18 20019 SWEETGUM FOREST - I	Jun-18 871	10 FM 1960	\$4,686.21	Jun-22 6920 FM 1960 - C	\$8,048.30
Aug-18 20228 SUNNY SHORES - C \$4,672.74 Oct-28 20914 ATASCO VILLAS - C \$2,462.50	Aug-18 200	019 SWEETGUM FOREST - I	\$3,458.34	Oct-22 20218 ATASCOCITA SHORE - I	\$4,351.92
Aug-18 ATASCOCITA SHORES \$12,704.48 Dec-22 8010 TWELFITH FAIRWAY - I \$2,428.66 Aug-18 8306 BUNKER BEND - C \$2,266.60 Dec-22 8747 FM 1960 EAST - C \$4,441.25 Dec-22 8747 FM 1960 EAST - C \$4,297.22 Dec-22 7807 BEAVER LAKE CT - I \$2,716.81 Sep-18 20327 ACAPULCO COVE - C \$4,867.77 Sep-18 8203 AMBER COVE - C \$3,181.84 Oct-18 819 REBAWOOD - C \$4,589.81 Oct-18 20330 ATASCOCITA SHORES - I \$5,149.74 Oct-18 20320 ATSCOCITA SHORES - C \$5,654.12 Dec-22 8747 FM 1960 EAST - C \$5,654.12 Dec-22 8747 FM 1960 EAST - C \$4,441.25 Dec-22 7807 BEAVER LAKE CT - I \$2,716.81 S2,716.81 S2,	Aug-18 202 Aug-18 780	228 SUNNY SHORES - C 06 PINE GREEN - C	\$4,672.74 \$2,125.90	Oct-22 20014 ATASCA VILLAS - C	\$2,462.50
Aug-18 20015 LEGEN OAKS - C \$2,579.92 Sep-18 8202 AMBER COVE - C \$4,297.22 Sep-18 8203 AMBER COVE - C \$4,867.77 Sep-18 8203 AMBER COVE - C \$3,181.84 Oct-18 8519 REBAWOOD - C \$4,589.81 Oct-18 20330 ATASCOCITA SHORES - I \$5,149.74 Oct-18 20320 ATSCOCITA SHORES - C \$5,654.12	Aug-18 AT Aug-18 830	ASCOCITA SHORES 06 BUNKER BEND - C	\$12,704.48 \$2,266.60	Dec-22 8010 TWELFTH FAIRWAY - I Dec-22 8747 FM 1960 EAST - C	\$2,428.66 \$4,441.25
Sep-18 8203 AMBER COVE - C \$3,181.84 Oct-18 8519 REBAWOOD - C \$4,589.81 Oct-18 20330 ATASCOCITA SHORES - I \$5,149.74 Oct-18 20320 ATSCOCITA SHORES - C \$5,654.12	Aug-18 200 Sep-18 822	015 LEGEN OAKS - C 22 AMBER COVE - C	\$4,297.22	Dec-22 7807 BEAVER LAKE CT - I	\$2,716.81
Oct-18 20330 ATASCOCITA SHORES - I \$5,149,74 Oct-18 20320 ATSCOCITA SHORES - C \$5,654.12	Sep-18 820	03 AMBER COVE - C	\$3,181.84		
	Oct-18 203	330 ATASCOCITA SHORES - I	\$5,149.74		
TOTAL \$659,898.93 TOTAL \$1,340,971.13	201-10 200		¥0,004.12		
	ТО	TAL	\$659,898.93	TOTAL	\$1,340,971.13

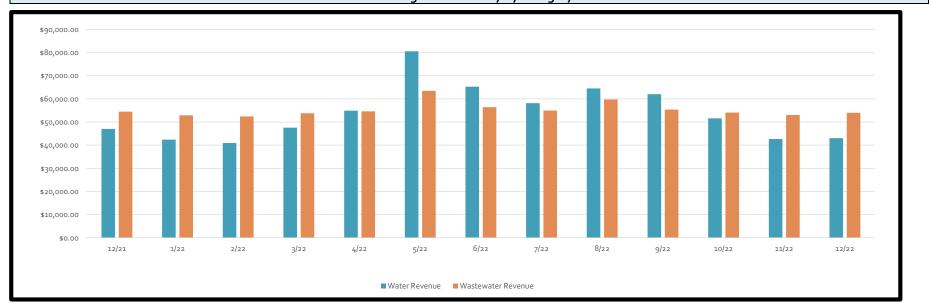
	SEWER LINE REPAIRS	
REPAIR DATE	ADDRESS	COST
Apr-15 19703 FAII	RWAY ISLAND - C	\$2,860.0
Jun-15 20019 SW	EETGUM FOREST - C	\$4,083.2
Jun-15 7803 LAKE	MIST - C	\$3,085.0
Oct-15 GOLF COL	JRSE STORM LINE	\$9,459,6
Nov-15 20314 ALL	EGRO SHORES - C	\$5,720.3
Nov-15 20511 PEF	RRYOAK - C	\$3,025.0
Oct-15 8307 REB/	AWOOD - C	\$8,307.7
Nov-15 8218 AMB	ER COVE - I	\$2,731.4
Dec-15 20014 EIG	HTEENTH FAIRWAY - C	\$37,580.5
Nov-15 20014 EIG	HTEENTH FAIRWAY - C	\$3,200.8
Jun-16 LIFT STAT	ION 1	\$2,453.9
Jun-16 PURCHAS	ED 18" CHECK VALVE	\$14,522.3
Jun-16 8307 REB/	AWOOD - I	\$3,090.5
Jul-16 7907 PINE	GREEN - I	\$2,223.1
Jul-16 GIS Survey	/	\$5,780.0
Aug-16 GIS Survey	/	\$7,760.0
Sep-16 GIS Survey		\$2,760.0
Jan-17 8314 BUNI		\$3,502.4
Jan-17 20303 SPC		\$2,626.8
Feb-17 19706 FAII		\$4,876.6
Mar-17 20303 SPC		\$2,531.2
Feb-17 8314 BUNI		\$2,750.0
	SCOCITA SHORES - C	\$2,750.0
May-17 20303 SPC		\$2,026.2
Aug-17 21219 KIN		\$6,100.0
Aug-17 21219 KIN		\$4,535.5
Dec-17 8318 BUNI		\$38,222.1
May-18 8731 PINE		\$9,578.1
Aug-18 8743 PINE		\$5,679.0
Jan-19 SUNNY SH		\$7,579.1
May-19 21219 KIN		\$8,863.2
	IORES;COUNTRY CLUB	\$59,876.3
Jun-19 COUNTRY	CLUB	\$6,291.9
Aug-18 TWELFTH	FAIRWAY;FAIRWAY ISLAND	\$4,988.5
	AREA - TV STORM LINES	\$3,834.3
	S PLACE - SEWER MAIN	\$68,934.4
Nov-19 7927 FM 1		\$4,380.7
Oct-20 8338 BUNI		\$2,735.1
Dec-20 8006 FM 1		\$3,698.9
Jan-21 8415 PINE		\$4,245.4
Jan-21 20402 PEF		\$4,371.3
Mar-21 8730 TIMB		\$3,310.6
Mar-21 7625 FM 1		\$14,305.9
Feb-22 7903 PINE Dec-22 19903 SW	EETGUM FOREST - I	\$7,069.2 \$2,458.7
TOTAL		\$410,766.1



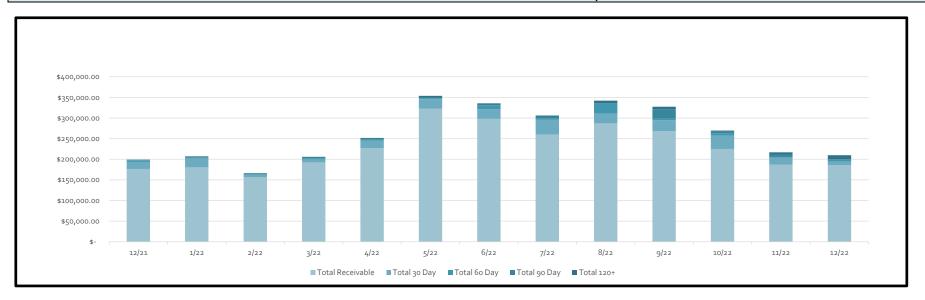
Billing Summary

Description	Jan-22	Jan-23		
Number of Accounts Billed	1932	1930		
Avg Water Use for Accounts Billed in gallon	10,160	11,198		
Total Billed	\$ 171,416	\$ 180,273		
Total Aged Receivables	\$ 5 , 182	\$ 5,508		
Total Receivables	\$ 176 , 598	\$ 185,781		

12 Billing Month History by Category



12 Month Accounts Receivable and Collections Report



Date	Total Receivable	Total 30 Day	Total 6o Day	Total 90 Day	Total 120+
12/21	\$ 176,598.20	\$ 16,948.01	\$ 3,156.66	\$ 1,108.38	\$ 1,020.46
1/22	\$ 180,421.54	\$ 21,596.49	\$ 2,986.42	\$ 740.14	\$ 1,246.80
2/22	\$ 156,160.62	\$ 6,017.91	\$ 1,750.41	\$ 1,084.32	\$ 1,536.14
3/22	\$ 192,473.63	\$ 7,205.33	\$ 3,305.18	\$ 1,000.62	\$ 2,072.28
4/22	\$ 226,969.93	\$ 17,952.56	\$ 2,588.04	\$ 2,089.32	\$ 2,296.91
5/22	\$ 323,344.07	\$ 22,216.59	\$ 2,849.37	\$ 1,600.40	\$ 3,740.43
6/22	\$ 298,018.91	\$ 23,393.81	\$ 9,693.69	\$ 1,869.64	\$ 2,623.96
7/22	\$ 260,407.34	\$ 36,144.76	\$ 3,347.07	\$ 3,858.11	\$ 2,373.06
8/22	\$ 287,224.72	\$ 24,032.20	\$ 23,078.89	\$ 2,203.78	\$ 5,816.61
9/22	\$ 268,345.93	\$ 26,421.06	\$ 4,508.82	\$ 22,174.29	\$ 5,874.63
10/22	\$ 225,099.36	\$ 31,981.64	\$ 6,400.34	\$ 3,300.67	\$ 2,873.28
11/22	\$ 187,223.92	\$ 16,911.93	\$ 2,773.61	\$ 4,376.50	\$ 5,614.98
12/22	\$ 185,781.42	\$ 8,748.44	\$ 3,902.71	\$ 2,066.32	\$ 9,241.00

Board Consideration to Write Off	\$0.00	
Board Consideration Collections	\$0.00	
Delinquent Letters Mailed	118	1/9/2023
Delinquent Tags Hung	76	1/18/2023
Disconnects for Non Payment	14	1/30/2023



Water Production and Quality

Water Quality Report -Disinfection Monitoring

Current Annual Avg

2.30

Date CL2 Avg
Nov-21 2.07
Dec-21 2.34
Jan-22 2.63
Feb-22 2.37
Mar-22 2.87
Apr-22 2.22
May-22 2.29
Jun-22 2.21

1.76

1.85

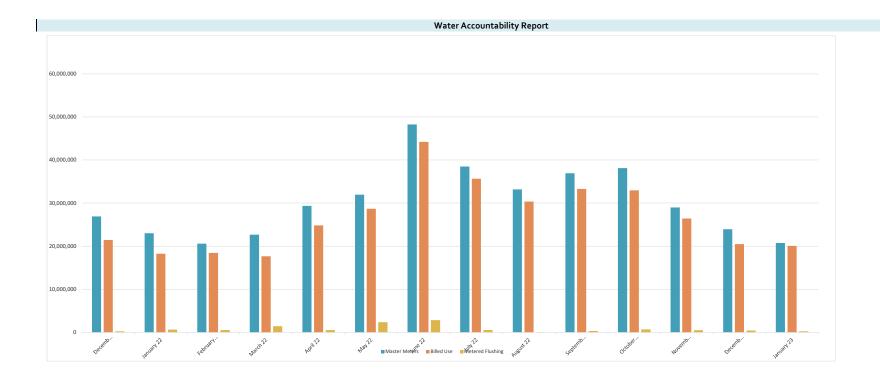
Jul-22

Aug-22

Sep-22 Oct-22

Nov-22





			Traces reconstantly report instantal								
Month	Read Date	Number of Connections	Calendar Month Pumped	Master Meters	Billed Use	Master Meters - Billed Use,	Master Meters - Billed Use / Billed Use, %	Metered Flushing	Gal.s Loss (-)	Accounted For %	Non Metered Water
Dec-21	12/27/21	1946	26,732,000	26,884,000	21,437,000	5,447,000	20.26%	239,250	3,389,750	87%	1,818,000
Jan-22	1/26/22	1946	23,944,000	22,984,000	18,237,000	4,747,000	20.65%	656,000	3,531,250	85%	559,750
Feb-22	2/24/22	1948	20,956,000	20,571,000	18,438,000	2,133,000	10.37%	546,500	592,000	97%	994,500
Mar-22	3/25/22	1949	26,148,000	22,649,000	17,654,000	4,995,000	22.05%	1,406,750	1,733,200	92%	1,855,050
Apr-22	4/26/22	1950	29,282,000	29,342,000	24,799,000	4,543,000	15.48%	540,000	3,349,500	89%	653,500
May-22	5/26/22	1950	35,163,000	31,947,000	28,667,000	3,280,000	10.27%	2,349,000	829,000	97%	102,000 *.
Jun-22	6/28/22	1950	46,051,000	48,228,000	44,177,000	4,051,000	8.40%	2,817,000	1,216,000	97%	18,000
Jul-22	7/27/22	1950	43,068,000	38,476,000	35,668,000	2,808,000	7.30%	549,000	(129,500)	100%	2,388,500 *:
Aug-22	8/24/22	1951	35,237,000	33,154,000	30,345,000	2,809,000	8.47%	46,500	2,529,500	92%	233,000
Sep-22	9/27/22	1953	36,320,000	36,928,000	33,285,000	3,643,000	9.87%	324,000	3,316,750	91%	2,250
Oct-22	10/27/22	1952	38,346,000	38,117,000	32,933,000	5,184,000	13.60%	670,500	2,113,500	94%	2,400,000
Nov-22	11/30/22	1952	25,683,000	28,984,000	26,405,000	2,579,000	8.90%	493,000	2,086,000	93%	0
Dec-22	12/29/22	1951	26,223,000	23,941,000	20,454,000	3,487,000	14.56%	436,500	2,426,500	90%	624,000
Jan-23	1/27/23	1951	23,085,000	20,732,000	20,045,000	687,000	3.31%	249,500	363,500	98%	74000

*Added 479,000 to billed for 132-01993-00

*Sold 60,000 gals to HC151 on 07/17/2022

HC 132 Pymts for 1/1/22 - 1/31/22

					,				
Web - CC	CC ACH	CC Instapay	IVR - CC	Web - Eck 80	Instapay - Eck		IVR - Eck	Uscan	Ureceivable
245	157	45	36	80	5	476	53	344	354
				HC 13	2 Pymts for 2/1	/22 - 2/28/22	Total Pa	yments	179
Web - CC	CC ACH	CC Instapay	IVR - CC	Web - Eck	Instapay - Eck	Bank ACH	IVR - Eck	Uscan	Ureceivable
236	164	28	34	79	10	482	51	372	350
				HC 13	2 Pymts for 3/1	./22 - 3/31/22	Total Pa	yments	180
Web - CC	CC ACH	CC Instapay	IVR - CC	Web - Eck	Instapay - Eck	Bank ACH	IVR - Eck	Uscan	Ureceivable
239	157	39	41	89	11	483	49	393	352
				HC 13	2 Pymts for 4/1	./22 - 4/30/22	Total Pa	yments	185
Web - CC	CC ACH	CC Instapay	IVR - CC	Web - Eck	Instapay - Eck	Bank ACH	IVR - Eck	Uscan	Ureceivable
225	161	31	31	88	6	484	48	349	343
				HC 13	2 Pymts for 5/1	./22 - 5/31/22	Total Pa	yments	1766
Web - CC	CC ACH	CC Instapay	IVR - CC	Web - Eck	Instapay - Eck	Bank ACH	IVR - Eck	Uscan	Ureceivables
231	164	39	26	85	9	490	49	361	342
				HC 13	2 Pymts for 6/1	/22 - 6/30/22	Total Pa	yments	1796
Web - CC	CC ACH	CC Instapay	IVR - CC	Web - Eck	Instapay - Eck	Bank ACH	IVR - Eck	Uscan	Ureceivables
252	161	44	48	107	6	492	50	333	359
				HC 13	2 Pymts for 7/1	./22 - 7/31/22	Total Pa	yments	1852
Web - CC	CC ACH	CC Instapay	IVR - CC	Web - Eck	Instapay - Eck	Bank ACH	IVR - Eck	Uscan	Ureceivables
280	169	40	35	90	10	494	49	336	353
				HC 13	2 Pymts for 8/1	./22 - 8/31/22	Total Pa	yments	1856
Web - CC	CC ACH	CC Instapay	IVR - CC	Web - Eck	Instapay - Eck	Bank ACH	IVR - Eck	Uscan	Ureceivables
211	163	41	33	88	7	498	53	360	358
					2 Pymts for 9/1		Total Pa		1812
Web - CC	CC ACH	CC Instapay	IVR - CC		Instapay - Eck		IVR - Eck	Uscan	Ureceivables
237	172	42	31	89	10	501	52	326	342
				HC 132	Pymts for 10/1	./22 - 10/31/22	Total Pa	yments	1802
Web - CC	CC ACH	CC Instapay	IVR - CC	Web - Eck	Instapay - Eck	Bank ACH	IVR - Eck	Uscan	Ureceivables
237	167	42	36	94	6	501	50	340	338
				HC 132	Pymts for 11/1	/22 - 11/30/22	Total Pa	yments	1811
Web - CC	CC ACH	CC Instapay	IVR - CC	Web - Eck	Instapay - Eck	Bank ACH	IVR - Eck	Uscan	Ureceivables
211	166	33	35	79	7	505	30	245	310
				HC 132	Pymts for 11/1	/22 - 11/30/22	Total Pa	yments	1621
Web - CC	CC ACH	CC Instapay	IVR - CC	Web - Eck	Instapay - Eck	Bank ACH	IVR - Eck	Uscan	Ureceivables
270	166	57	35	105	10	505	39	402	344
				HC 132	Pymts for 01/2	1/23 - 01/31/23	Total Pa	yments	1933
Web - CC	CC ACH	CC Instapay	IVR - CC	Web - Eck	Instapay - Eck	Bank ACH	IVR - Eck	Uscan	Ureceivables

245 172 42 38

Bank ACH = Customers set up for recurring draft with their bank account

IVR - Eck = Customer made a payment by check by phone

Uscan = Customer mailed in payment to PO Box on remit stub

86

Ureceivables Customer has set up payment through their bank and it is a wire transfer

Walk-in = Customer came in to one of our payment offices and made payment with check, cashiers check or money order

501

40 315

Total Payments

314

1760

								n! Think before	
Sched#	District	Asset ID	Asset Description	Asset Address	Activity Code	Activity Description	Interval		Next Sched
<u>10316</u>	HC132	HC132- GRSTRPAJSCAR WASH1	GREASE TRAP AJ'SCARWASH- AJ'SCARWASH	8740 Fm 1960 E	INGREASCO M	Monthly Grease Trap Inspections - Commercial	3-M	12/28/2022	3/1/2023
	HC132	HC132- GRSTRPALLURE NAILS3	GREASE TRAP ALLURENAILS ALLURENAILS	Houston Pkwy Dom1	INGREASCO M	Monthly Grease Trap Inspections - Commercial	3-M	12/28/2022	3/1/2023
<u>10337</u>	HC132	HC132- GRSTRPAPPLEB EES1	GREASE TRAP APPLEBEES- APPLEBEES	6925 Fm 1960 E	INGREASCO M	Monthly Grease Trap Inspections - Commercial	3-M	12/29/2022	3/1/2023
<u>10281</u>	HC132	HC132- GRSTRPATASC	GREASE TRAP ATASCOCITACOUNTRYCLUB- ATASCOCITACOUNTRYCLUB	20114 Pinehurst Dr	INGREASCO M	Monthly Grease Trap Inspections - Commercial	3-M	12/27/2022	3/1/2023
<u>10349</u>	HC132	HC132- GRSTRPATASC OCITAPLAZA1	GREASE TRAP ATASCOCITAPLAZA- ATASCOCITAPLAZA	7500 Atascocita Rd	INGREASCO M	Monthly Grease Trap Inspections - Commercial	3-M	12/29/2022	3/1/2023
10287	HC132	HC132- GRSTRPBESTD ONUTS1	GREASE TRAP BESTDONUTS-BESTDONUTS	8005 Fm 1960 E	INGREASCO M	Monthly Grease Trap Inspections - Commercial	3-M	12/27/2022	3/1/2023
10299	HC132	HC132- GRSTRPBURGE RKING1	GREASE TRAP BURGERKING BURGERKING	6944 Fm 1960 E	INGREASCO M	Monthly Grease Trap Inspections - Commercial	3-M	12/27/2022	3/1/2023
<u>10350</u>	HC132	HC132- GRSTRPCAJUN CRAWFISH(PINE	GREASE TRAP CAJUNCRAWFISH(PINEECH ORETAILCENTER)- CAJUNCRAWFISH(PINEECH ORETAIL CENTER)	8502 Fm 1960 E	INGREASCO M	Monthly Grease Trap Inspections - Commercial	3-M	12/29/2022	3/1/2023
<u>10314</u>	HC132	HC132- GRSTRPCHEVR ON1	GREASE TRAP CHEVRON- CHEVRON	8750 Fm 1960 E	INGREASCO M	Monthly Grease Trap Inspections - Commercial	3-M	12/28/2022	3/1/2023
<u>10305</u>	HC132	HC132- GRSTRPCHIL-FIL A1	GREASE TRAP CHIL-FIL-A- CHIL-FIL-A	19220 W Lake Houston Pkwy	INGREASCO M	Monthly Grease Trap Inspections - Commercial	3-M	12/27/2022	3/1/2023
<u>10324</u>	HC132	HC132- GRSTRPCHILIS(BRINKERTEXAS	GREASE TRAP CHILIS(BRINKERTEXASLP)- CHILIS(BRINKERTEXASLP)	7359 Fm 1960 E	INGREASCO M	Monthly Grease Trap Inspections - Commercial	3-M	12/28/2022	3/1/2023
<u>10339</u>	HC132	HC132- GRSTRPCHRIST ANBROTHERSA UTOMOTIVE1	GREASE TRAP CHRISTANBROTHER'SAUTO MOTIVE- CHRISTANBROTHER'SAUTO MOTIVE	6935 Atascocita Rd	INGREASCO M	Monthly Grease Trap Inspections - Commercial	3-M	12/29/2022	3/1/2023
10307	HC132	HC132- GRSTRPCOOKIE CO2	GREASE TRAP COOKIECO	19250 W Lake Houston Pkwy Dom1	INGREASCO M	Monthly Grease Trap Inspections - Commercial	3-M	12/28/2022	3/1/2023
<u>10296</u>	HC132	HC132- GRSTRPCRUMB LECOOKIE1	GREASE TRAP CRUMBLECOOKIE- CRUMBLECOOKIE	7132 Fm 1960 E Bldg A	INGREASCO M	Monthly Grease Trap Inspections - Commercial	3-M	12/27/2022	3/1/2023
<u>10340</u>	HC132	HC132- GRSTRPDENNY S1	GREASE TRAP DENNY'S- DENNY'S	6920 Fm 1960 E	INGREASCO M	Monthly Grease Trap Inspections - Commercial	3-M	12/28/2022	3/1/2023
	HC132	HC132- GRSTRPDIRTYJ UICYBURGER1	GREASE TRAP DIRTYJUICYBURGER- DIRTYJUICYBURGER	6713 FM 1960 E	INGREASCO M	Monthly Grease Trap Inspections - Commercial	3-M	12/29/2022	3/1/2023
<u>10301</u>	HC132	HC132- GRSTRPEXXON	GREASE TRAP EXXON- EXXON	7435 Fm 1960 E	INGREASCO	Monthly Grease Trap	3-M	12/27/2022	3/1/2023
10290	HC132	HC132-	GREASE TRAP F&LHAIRDESIGN- F&LHAIRDESIGN	8005 Fm 1960 E	INGREASCO M	Inspections - Commercial Monthly Grease Trap Inspections - Commercial	3-M	12/27/2022	3/1/2023
10323	HC132	HC132- GRSTRPFAMOU SWOK1	GREASE TRAP FAMOUSWOK FAMOUSWOK	6626 Fm 1960 E	INGREASCO M	Monthly Grease Trap Inspections - Commercial	3-M	12/28/2022	3/1/2023
<u>10289</u>	HC132	HC132-	GREASE TRAP FANTASICCUTS- FANTASICCUTS	8005 Fm 1960 E	INGREASCO M	Monthly Grease Trap Inspections - Commercial	3-M	12/27/2022	3/1/2023
	HC132	HC132-	GREASE TRAP FIVEGUYS- FIVEGUYS	7405 Fm 1960 E	INGREASCO M	Monthly Grease Trap Inspections - Commercial	3-M	12/28/2022	3/1/2023
	HC132	HC132- GRSTRPGURDY SCARWASH1	GREASE TRAP GURDY'SCARWASH- GURDY'SCARWASH	6811 Atascocita Rd	INGREASCO M	Monthly Grease Trap Inspections - Commercial	3-M	12/29/2022	3/1/2023
	HC132	TOP#811	GREASE TRAP HANDISTOP#81- HANDISTOP#81	8010 Fm 1960 E	INGREASCO M	Monthly Grease Trap Inspections - Commercial	3-M	12/29/2022	3/1/2023
	HC132	ANDDENTAL1	GREASE TRAP HEARTLANDDENTAL- HEARTLANDDENTAL	6400 Fm 1960 E	INGREASCO M	Monthly Grease Trap Inspections - Commercial	3-M	1/25/2023	3/1/2023
	HC132	HC132- GRSTRPHEB1	GREASE TRAP HEB- HEB#498(STOREDELI)	7405 Fm 1960 E	INGREASCO M	Monthly Grease Trap Inspections - Commercial	3-M	12/28/2022	3/1/2023
10321	HC132	HC132- GRSTRPHEB2	GREASE TRAP HEB- HEB#498(STORE)	7405 Fm 1960 E	INGREASCO M	Monthly Grease Trap Inspections - Commercial	3-M	12/28/2022	3/1/2023
	HC132	HC132- GRSTRPIHOP1	GREASE TRAP IHOP-IHOP	7353 Fm 1960 E	INGREASCO M	Monthly Grease Trap Inspections - Commercial	3-M	12/28/2022	3/1/2023
<u>10283</u>	HC132	HC132- GRSTRPITALIAN OS1	GREASE TRAP ITALIANO'S- ITALIANO'S	8110 Fm 1960 E	INGREASCO M	Monthly Grease Trap Inspections - Commercial	3-M	12/27/2022	3/1/2023

Sched#	District	Asset ID	Asset Description	Asset Address	Activity Code	Activity Description	Interval	Last Comp	Next Sched
10304	HC132	HC132-	GREASE TRAP	7417 Fm 1960 E	INGREASCO	Monthly Grease Trap	3-M	12/27/2022	3/1/2023
		GRSTRPJACKIN THEBOX1	JACKINTHEBOX- JACKINTHEBOX		М	Inspections - Commercial			
	HC132	HC132- GRSTRPKROGE R5	GREASE TRAP KROGER- KROGER	19250 W Lake Houston Pkwy Dom1	INGREASCO M	Monthly Grease Trap Inspections - Commercial	3-M	12/28/2022	3/1/2023
<u>10331</u>	HC132	HC132- GRSTRPKWIKKA RLUBE1	GREASE TRAP KWIKKARLUBE- KWIKKARLUBE	8001 Fm 1960 E	INGREASCO M	Monthly Grease Trap Inspections - Commercial	3-M	12/29/2022	3/1/2023
<u>10328</u>	HC132	HC132- GRSTRPLAKEH OUSTONAUTOM OTIVE- GOODYFAR1	GREASE TRAP LAKEHOUSTONAUTOMOTIV	7625 Fm 1960 E	INGREASCO M	Monthly Grease Trap Inspections - Commercial	3-M	12/29/2022	3/1/2023
10302	HC132	HC132-	GREASE TRAP LAVILLAMEXICANRESTAURA	7920 Fm 1960 E	INGREASCO M	Monthly Grease Trap Inspections - Commercial	3-M	12/27/2022	3/1/2023
10292	HC132	HC132- GRSTRPLOSTCA	GREASE TRAP LOSTCAJUN- LOSTCAJUN	7500 Atascocita Rd	INGREASCO M	Monthly Grease Trap Inspections - Commercial	3-M	12/27/2022	3/1/2023
10342	HC132	JUN1 HC132- GRSTRPLUPETO		7215 Fm 1960 E	INGREASCO M	Monthly Grease Trap Inspections - Commercial	3-M	12/29/2022	3/1/2023
10315	HC132	RTILLA1 HC132- GRSTRPMANEE VENTHAIRSALO	LUPETORTILLA GREASE TRAP MANEEVENTHAIRSALON- MANEEVENTHAIRSALON	8750 Fm 1960 E	INGREASCO M	Monthly Grease Trap Inspections - Commercial	3-M	12/28/2022	3/1/2023
10346	HC132	HC132- GRSTRPMARCO SPIZZA1	GREASE TRAP MARCO'SPIZZA- MARCO'SPIZZA	7203 Atascocita Rd	INGREASCO M	Monthly Grease Trap Inspections - Commercial	3-M	12/29/2022	3/1/2023
10298	HC132	HC132- GRSTRPMCDON ALDS#76921	GREASE TRAP	6904 Fm 1960 E	INGREASCO M	Monthly Grease Trap Inspections - Commercial	3-M	12/27/2022	3/1/2023
<u>10291</u>	HC132	HC132- GRSTRPNEWOR	GREASE TRAP NEWORLEANSSEAFOOD- NEWORLEANSSEAFOOD	8005 Fm 1960 E	INGREASCO M	Monthly Grease Trap Inspections - Commercial	3-M	12/27/2022	3/1/2023
<u>10303</u>	HC132	HC132- GRSTRPOAKFO RESTELEMENTA RYSCHOOL1	GREASE TRAP OAKFORESTELEMENTARYS CHOOL- OAKFORESTELEMENTARYS CHOOL	6400 Kingwood Glen Dr	INGREASCO M	Monthly Grease Trap Inspections - Commercial	3-M	12/27/2022	3/1/2023
10294	HC132	HC132- GRSTRPONTHE ROX- BARANDGRILL1	GREASE TRAP ONTHEROX- BARANDGRILL-ONTHEROX- BARANDGRILL	7500 Atascocita Rd	INGREASCO M	Monthly Grease Trap Inspections - Commercial	3-M	12/27/2022	3/1/2023
<u>10311</u>	HC132	HC132- GRSTRPPAPAJO HNS6	GREASE TRAP PAPAJOHNS- PAPAJOHNS	19250 W Lake Houston Pkwy Dom1	INGREASCO M	Monthly Grease Trap Inspections - Commercial	3-M	12/28/2022	3/1/2023
<u>10284</u>	HC132	HC132-	GREASE TRAP PETER&LISASALON- PETER&LISASALON	8110 Fm 1960 E	INGREASCO M	Monthly Grease Trap Inspections - Commercial	3-M	12/27/2022	3/1/2023
<u>10336</u>	HC132	HC132- GRSTRPPIZZAH UT1	GREASE TRAP PIZZAHUT- PIZZAHUT	6400 Fm 1960 E	INGREASCO M	Monthly Grease Trap Inspections - Commercial	3-M	12/28/2022	3/1/2023
10295	HC132	HC132- GRSTRPPOTBEL LYS1	GREASE TRAP POTBELLYS- POTBELLYS	7132 Fm 1960 E Bldg A	INGREASCO M	Monthly Grease Trap Inspections - Commercial	3-M	12/27/2022	3/1/2023
10343	HC132	HC132-	GREASE TRAP SHELLCARWASH- SHELLCARWASH	7501 Fm 1960 E	INGREASCO M	Monthly Grease Trap Inspections - Commercial	3-M	12/29/2022	3/1/2023
10293	HC132	HC132- GRSTRPSHERR YSCUTCO.1	GREASE TRAP SHERRY'SCUTCOVACANT	7500 Atascocita Rd	INGREASCO M	Monthly Grease Trap Inspections - Commercial	3-M	12/27/2022	3/1/2023
10345	HC132	HC132- GRSTRPSHIPLE YS1	GREASE TRAP SHIPLEYS- SHIPLEYS	7211 Atascocita Rd	INGREASCO M	Monthly Grease Trap Inspections - Commercial	3-M	12/29/2022	3/1/2023
10338	HC132	HC132- GRSTRPSHOGU	GREASE TRAP SHOGUNJAPANESEGRILL- SHOGUNJAPANESEGRILL	7069 Fm 1960 E	INGREASCO M	Monthly Grease Trap Inspections - Commercial	3-M	12/29/2022	3/1/2023
	HC132	HC132- GRSTRPSONIC1	GREASE TRAP SONIC-SONIC		INGREASCO M	Monthly Grease Trap Inspections - Commercial	3-M	12/27/2022	3/1/2023
	HC132	HC132- GRSTRPSPORT SCLIPS7	GREASE TRAP SPORTSCLIPS- SPORTSCLIPS	19250 W Lake Houston Pkwy Dom1	INGREASCO M	Monthly Grease Trap Inspections - Commercial	3-M	12/28/2022	3/1/2023
	HC132	HC132- GRSTRPSUBWA Y1		7405 Fm 1960 E	INGREASCO M	Monthly Grease Trap Inspections - Commercial	3-M	12/28/2022	3/1/2023
	HC132	HC132- GRSTRPSUPER CUTS1	GREASE TRAP SUPERCUTS- SUPERCUTS		INGREASCO M	Monthly Grease Trap Inspections - Commercial	3-M	12/28/2022	3/1/2023
10309	HC132	HC132- GRSTRPSUSHI4	GREASE TRAP SUSHI-SUSHI	19250 W Lake Houston Pkwy Dom1	INGREASCO M	Monthly Grease Trap Inspections - Commercial	3-M	12/28/2022	3/1/2023

0.1.1"	D: 4 : 4	A (10)				A 41 % B 1 44			re you print.
Sched#	District	Asset ID	Asset Description	Asset Address	Activity Code		Interval	Last Comp	
<u>10333</u>	HC132	HC132- GRSTRPTACOB ELL#28511	GREASE TRAP TACOBELL#2851- TACOBELL#2851	7126 Fm 1960 E	INGREASCO M	Monthly Grease Trap Inspections - Commercial	3-M	12/29/2022	3/1/2023
<u>10325</u>	HC132	HC132- GRSTRPTACOC ABANA1	GREASE TRAP TACOCABANA-TACOCABANA	7351 Fm 1960 E	INGREASCO M	Monthly Grease Trap Inspections - Commercial	3-M	12/28/2022	3/1/2023
<u>10282</u>	HC132	HC132- GRSTRPTAILI1	GREASE TRAP TAILI-TAILI	7948 FM 1960 E	INGREASCO M	Monthly Grease Trap Inspections - Commercial	3-M	12/27/2022	3/1/2023
<u>10347</u>	HC132	HC132- GRSTRPTARGE TSTORE(T2389)1	GREASE TRAP TARGETSTORE(T2389)- TARGETSTORE(T2389)	6931 Fm 1960 E	INGREASCO M	Monthly Grease Trap Inspections - Commercial	3-M	12/29/2022	3/1/2023
<u>10313</u>	HC132	HC132- GRSTRPTEXAC O(SBRINVESTM ENTS)1	GREASE TRAP TEXACO(SBRINVESTMENTS)- TEXACO(SBRINVESTMENTS)	19200 W Lake Houston Pkwy	INGREASCO M	Monthly Grease Trap Inspections - Commercial	3-M	12/28/2022	3/1/2023
<u>10318</u>	HC132	HC132-	GREASE TRAP TGFHAIRSALON- TGFHAIRSALON	7405 Fm 1960 E	INGREASCO M	Monthly Grease Trap Inspections - Commercial	3-M	12/28/2022	3/1/2023
<u>10329</u>	HC132	HC132- GRSTRPTHECE	GREASE TRAP THECENTREATATASCAOAK S-LITTLECEASARS	6300 Fm 1960 E	INGREASCO M	Monthly Grease Trap Inspections - Commercial	3-M	12/28/2022	3/1/2023
<u>10330</u>	HC132	HC132-	GREASE TRAP THECENTREATATASCAOAK S-GREATCLIPS	6300 Fm 1960 E	INGREASCO M	Monthly Grease Trap Inspections - Commercial	3-M	12/28/2022	3/1/2023
10288	HC132	HC132- GRSTRPTRAVIS	GREASE TRAP TRAVIS'- TRAVIS'	8005 Fm 1960 E	INGREASCO M	Monthly Grease Trap Inspections - Commercial	3-M	12/27/2022	3/1/2023
10322	HC132	HC132- GRSTRPWAL- MART1	GREASE TRAP WAL-MART- WAL-MART	6626 Fm 1960 E	INGREASCO M	Monthly Grease Trap Inspections - Commercial	3-M	12/28/2022	3/1/2023
<u>10286</u>	HC132	HC132- GRSTRPWANFU	GREASE TRAP WANFU- WANFU	8005 Fm 1960 E	INGREASCO M	Monthly Grease Trap Inspections - Commercial	3-M	12/27/2022	3/1/2023
<u>10285</u>	HC132	HC132-	GREASE TRAP WAZABISUSHI-WAZABISUSHI	8110 Fm 1960 E	INGREASCO M	Monthly Grease Trap Inspections - Commercial	3-M	12/27/2022	3/1/2023
<u>10326</u>	HC132	HC132- GRSTRPWENDY S1	GREASE TRAP WENDY'S- WENDY'S	7206 Fm 1960 E	INGREASCO M	Monthly Grease Trap Inspections - Commercial	3-M	12/29/2022	3/1/2023
<u>10306</u>	HC132	HC132- GRSTRPWINGS TOP1	GREASE TRAP WINGSTOP- WINGSTOP	19250 W Lake Houston Pkwy Dom1	INGREASCO M	Monthly Grease Trap Inspections - Commercial	3-M	12/28/2022	3/1/2023
<u>2713</u>	HC132	HC132-LS1	Harris County MUD # 132 - Lift Station # 1	8411 Fm 1960 Rd E	PM1YSUBPM	Annual Submersible Pump PM (Mechanical) must verify work type	12-M	7/8/2022	3/1/2023
<u>3635</u>	HC132	HC132-LS1	Harris County MUD # 132 - Lift Station # 1	8411 Fm 1960 Rd E	PM1YMCHL	Annual Mechanical Lubrication PM (Mechanical)	12-M	3/25/2022	3/1/2023
<u>3645</u>	HC132	HC132-LS1	Harris County MUD # 132 - Lift Station # 1	8411 Fm 1960 Rd E	PM1YGNLDE L	Annual Generator Electrical Load Test for a Generator	12-M	3/25/2020	3/1/2023
<u>4673</u>	HC132	HC132-LS1	Harris County MUD # 132 - Lift Station # 1	E		Cellular Communications Monthly Service Fee	1-M	1/30/2023	3/1/2023
<u>7308</u>	HC132	HC132-LS1	Harris County MUD # 132 - Lift Station # 1	8411 Fm 1960 Rd E	PM1MGENLD	One Month Generator Load Test PM (Mechanical) must verify work type	1-M	2/8/2023	3/1/2023
<u>3115</u>	HC132	HC132-LS2	Harris County MUD # 132 - Lift Station # 2	7603 Kings River Pt	PM1YSUBPM	Annual Submersible Pump PM (Mechanical) must verify work type	12-M	3/11/2022	3/1/2023
<u>3636</u>	HC132	HC132-LS2	Harris County MUD # 132 - Lift Station # 2	7603 Kings River Pt	PM1YMCHL	Annual Mechanical Lubrication PM (Mechanical)	12-M	3/29/2022	3/1/2023
3646	HC132	HC132-LS2	Harris County MUD # 132 - Lift Station # 2	7603 Kings River Pt	PM1YGNLDE L	Annual Generator Electrical Load Test for a Generator	12-M	5/10/2022	3/1/2023
7309	HC132	HC132-LS2	Harris County MUD # 132 - Lift Station # 2	7603 Kings River Pt	PM1MGENLD		1-M	2/13/2023	3/1/2023
<u>3118</u>	HC132	HC132-LS3	Harris County MUD # 132 - Lift Station # 3	21310 Atascocita Point Dr	PM1YSUBPM	Annual Submersible Pump PM (Mechanical) must verify work type	12-M	3/17/2022	3/1/2023
<u>3637</u>	HC132	HC132-LS3	Harris County MUD # 132 - Lift Station # 3	21310 Atascocita Point Dr	PM1YMCHL	Annual Mechanical Lubrication PM (Mechanical)	12-M	3/29/2022	3/1/2023
<u>3647</u>	HC132	HC132-LS3	Harris County MUD # 132 - Lift Station # 3	21310 Atascocita Point Dr	PM1YGNLDE L	Annual Generator Electrical Load Test for a Generator	12-M	3/4/2022	3/1/2023
<u>7310</u>	HC132	HC132-LS3	Harris County MUD # 132 - Lift Station # 3	21310 Atascocita Point Dr	PM1MGENLD	One Month Generator Load Test PM (Mechanical) must verify work type	1-M	1/9/2023	3/1/2023
<u>3638</u>	HC132	HC132-WP1	Harris County MUD # 132 - Water Plant # 1	8502 Rebawood Dr	PM1YMCHL	Annual Mechanical Lubrication PM (Mechanical)	12-M	3/24/2022	3/1/2023

13 Feb 2023 11:25:08PM CST

								n! Think beto	
Sched#	District	Asset ID	Asset Description	Asset Address	Activity Code	Activity Description	Interval	Last Comp	Next Sched
	HC132	HC132-WP1	Harris County MUD # 132 - Water Plant # 1	8502 Rebawood Dr	PM1YGNLDE L	Annual Generator Electrical Load Test for a Generator	12-M	4/5/2022	3/1/2023
	HC132	HC132-WP1	Harris County MUD # 132 - Water Plant # 1	8502 Rebawood Dr	MTXCCCOM	Cellular Communications Monthly Service Fee	1-M	1/30/2023	3/1/2023
<u>7311</u>	HC132	HC132-WP1	Harris County MUD # 132 - Water Plant # 1	8502 Rebawood Dr	PM1MGENLD	One Month Generator Load Test PM (Mechanical) must verify work type	1-M	1/3/2023	3/1/2023
<u>3639</u>	HC132	HC132-WP2	Harris County MUD # 132 - Water Plant # 2	19441 W Lake Houston Pkwy	PM1YMCHL	Annual Mechanical Lubrication PM (Mechanical)	12-M	3/22/2022	3/1/2023
<u>3651</u>	HC132	HC132-WP2	Harris County MUD # 132 - Water Plant # 2	19441 W Lake Houston Pkwy	PM1YGNLDE L	Annual Generator Electrical Load Test for a Generator	12-M	3/7/2022	3/1/2023
7312	HC132	HC132-WP2	Harris County MUD # 132 - Water Plant # 2	19441 W Lake Houston Pkwy	PM1MGENLD	One Month Generator Load Test PM (Mechanical) must verify work type	1-M	2/9/2023	3/1/2023
<u>1546</u>	HC132	HC132-WP1	Harris County MUD # 132 - Water Plant # 1	8502 Rebawood Dr	PM3MMCHL	Three Month Mechanical Lubrication PM (Mechanical)	3-M	12/6/2022	3/1/2023
<u>1547</u>	HC132	HC132-WP2	Harris County MUD # 132 - Water Plant # 2	19441 W Lake Houston Pkwy	PM3MMCHL	Three Month Mechanical Lubrication PM (Mechanical)	3-M	12/6/2022	3/1/2023
10332	HC132	HC132- GRSTRPTINROO FBBQ1	GREASE TRAP TINROOFBBQ- TINROOFBBQ	18918 Town Center Blvd	INGREASCO M	Monthly Grease Trap Inspections - Commercial	3-M	1/25/2023	4/1/2023
	HC132	HC132-LS1	Harris County MUD # 132 - Lift Station # 1	E		Annual Electrical System & MCC PM (Electrical)	12-M	4/11/2022	4/1/2023
6285	HC132	HC132-LS1	Harris County MUD # 132 - Lift Station # 1	E	PM6MMCKLV	Six Month Check Valve PM (Mechanical) must verify work type	2-M	2/8/2023	4/1/2023
3102	HC132	HC132-LS2	Harris County MUD # 132 - Lift Station # 2	Pt	PM1YESCN	Annual Electrical System & MCC PM (Electrical)	12-M	4/1/2022	4/1/2023
	HC132	HC132-LS2	Harris County MUD # 132 - Lift Station # 2	Pt	PMLSCLEAN	Lift Station Cleanup	6-M	10/6/2022	4/1/2023
	HC132	HC132-LS3	Harris County MUD # 132 - Lift Station # 3	Point Dr	PM1YESCN	Annual Electrical System & MCC PM (Electrical)	12-M	4/1/2022	4/1/2023
	HC132	HC132-LS3	Station # 3	21310 Atascocita Point Dr	PMLSCLEAN	Lift Station Cleanup	6-M	10/6/2022	4/1/2023
3104	HC132	HC132-WP1	Harris County MUD # 132 - Water Plant # 1	8502 Rebawood Dr	PM1YESCN	Annual Electrical System & MCC PM (Electrical)	12-M	4/13/2022	4/1/2023
	HC132	HC132-WP1	Harris County MUD # 132 - Water Plant # 1	8502 Rebawood Dr	PM1YCHMFD	Annual Chemical Feed System PM (Chlorination) must verify work type	12-M	4/8/2022	4/1/2023
	HC132	HC132-WP2	Harris County MUD # 132 - Water Plant # 2	19441 W Lake Houston Pkwy	PM1YESCN	Annual Electrical System & MCC PM (Electrical)	12-M	4/15/2022	4/1/2023
3292	HC132	HC132-WP2	Harris County MUD # 132 - Water Plant # 2	19441 W Lake Houston Pkwy	PM1YCHMFD	Annual Chemical Feed System PM (Chlorination) must verify work type	12-M	4/8/2022	4/1/2023

Harris County Municipal Utility District No. 132								
DISPOSITION	NUMBER OF CALLS	PERCENTAGE						
Adjustment Requests	1	1.04%						
Billing Inquiries	22	22.92%						
Call Back no Answer	0	0.00%						
Covid	0	0.00%						
Current Resident/Pulled Meter	0	0.00%						
Delinquency	18	18.75%						
Escalation	4	4.17%						
General Account Inquiries	33	34.38%						
High Consumption	5	5.21%						
IVR/AVR Payment Inquiries	0	0.00%						
Misapplied Payment	0	0.00%						
Miscellaneous	2	2.08%						
MVI	2	2.08%						
MVI/MVO	0	0.00%						
MVO	4	4.17%						
New Service	0	0.00%						
No Water	1	1.04%						
Outbound call to Area Manager/ Other De	0	0.00%						
Password Reset	0	0.00%						
Payment Plan	2	2.08%						
Policy Dispute	0	0.00%						
Reread	0	0.00%						
Service Outages/Leaks	1	1.04%						
Smart Meter Inquiries	1	1.04%						
Tax Assessor	0	0.00%						
Trash Inquiry	0	0.00%						
Water Quality Concern	0	0.00%						

Sample	PWSID	PWS Name	Sample Site	County	Collection	Collection	Collector	Analysis	System	Sample	Source	Chlorine	Total	E. coli
ID	PWSID	PWS Name	Sample Site	County	Date	Time	Collector	Time	Type	Туре	Source	mg/L	Coliform	E. COII
1230380	1010616	HC MUD 132	7722 Twelth Fairway	Harris	01/04/23	13:30	RD	19:40	Public	Distribution	Well	1.89	not found	not found
1230381	1010616	HC MUD 132	20327 Sunny Shore	Harris	01/04/23	13:37	RD	19:40	Public	Distribution	Well	1.65	not found	not found
1230382	1010616	HC MUD 132	20335 Atascocita Shores	Harris	01/04/23	13:44	RD	19:40	Public	Distribution	Well	2.13	not found	not found
1230383	1010616	HC MUD 132	8338 Bunker Bend	Harris	01/04/23	13:52	RD	19:40	Public	Distribution	Well	1.99	not found	not found
1230384	1010616	HC MUD 132	8702 Summit Pines	Harris	01/04/23	13:59	RD	19:40	Public	Distribution	Well	1.47	not found	not found
1232364	1010616	HC MUD 132	7722 Twelth Fairway	Harris	01/17/23	11:19	RD	18:45	Public	Distribution	Well	2.50	not found	not found
1232365	1010616	HC MUD 132	Woods on Fairway 16	Harris	01/17/23	11:26	RD	18:45	Public	Distribution	Well	2.70	not found	not found
1232366	1010616	HC MUD 132	19603 Gamble Oak	Harris	01/17/23	11:33	RD	18:45	Public	Distribution	Well	2.60	not found	not found
1232367	1010616	HC MUD 132	19619 Autumn Creek	Harris	01/17/23	11:41	RD	18:45	Public	Distribution	Well	3.00	not found	not found
1232377	1010616	HC MUD 132	7068 FM 1960 24 Fitness	Harris	01/17/23	12:54	RD	18:45	Public	Distribution	Well	2.30	not found	not found

PROJECT NAME	PROJECT DURATION	PROJECT START DATE	PROJECT END DATE
ATASCOCITA CONSTRUCTION SCHEDULE	270 DAYS	23-Jan-23	

# OF TASK	TASK DESCRIPTION	TASK DURATION	START DATE	END DATE
1	Moving Equipment and Staging additional Material On-Site	1	27-Feb-23	28-Feb-23
2	Crew 1- Excavating, Boring & Installing the 8" WL at Hurst Forest Drive	9	28-Feb-23	9-Mar-23
3	Crew 2- Crossing Casing under Hurst Forest Drive	0	9-Mar-23	9-Mar-23
4	Install Fittings, Valves & Hydrants	5	9-Mar-23	14-Mar-23
5	Prep & Stake at Sweet Forest Lane	2	14-Mar-23	16-Mar-23
6	Crew 1- Excavating, Boring & Installing the 8" WL at Sweet Forest Lane	9	16-Mar-23	25-Mar-23
7	Crew 2- Crossing Casing under Sweet Forest Lane	0	25-Mar-23	25-Mar-23
8	Install Fittings, Valves & Hydrants	5	25-Mar-23	30-Mar-23
9	Pressure Testing & BAC Sample	1	30-Mar-23	31-Mar-23

*** PLEASE NOTE WE AVERAGE 100'-300' EVERY 3 DAYS INCLUDINING ALL MISC. FITTINGS ***

DATES DO NOT INCLUDE RAIN DAYS OR UNFORESEEN DELAYS LOCATING EXISTING WATERLINE AND SERVICES***

*** RESTORATION, PRESSURE TESTING AND BAC T SAMPLES WILL BE DONE ACCORDINGLY ***

SECOND AMENDED AND RESTATED MAINTENANCE SERVICES AGREEMENT

STATE OF TEXAS §

COUNTY OF HARRIS §

This Second Amended and Restated Maintenance Services Agreement (the "Agreement) is made and entered into as of this 16th day of February, 2023, by and between Harris County Municipal Utility District No. 132 (the "District"), a political subdivision of the State of Texas created and operated pursuant to the article XVI, Section 59 of the Texas Constitution and Chapters 49 and 54 of the Texas Water Code, as amended; and Stuckey's, LLC ("Stuckey's"), a Texas limited liability company.

RECITALS

WHEREAS, the District operates certain water, sewer and drainage facilities further described on the diagram labeled Maintenance Areas attached hereto and by this reference made a part hereof (the "Maintenance Areas"); and

WHEREAS, the Maintenance Areas need regular and ongoing mowing, turf maintenance, and cleaning; and

WHEREAS, the Board of Directors of the District (the "Board") has determined it is necessary to engage a contractor to make periodic inspections and perform regular mowing, turf maintenance, and cleaning of the Maintenance Area;

WITNESSETH

For and in consideration for the mutual promises, covenants, obligations and benefits set forth in this Agreement, the District and Stuckey's do hereby agree and contract as follows:

ARTICLE I SERVICES

Section 1.1. <u>Routine Maintenance Work</u>. Stuckey's shall perform the work outlined in **Exhibit A**, attached hereto and by this reference made a part hereof, on the Maintenance Areas. Stuckey's shall perform such maintenance work on a prompt and regular basis according to the schedule set out in Exhibit A.

A. <u>Mowing.</u> Grass shall be cut to uniform height of 4 to 6 inches for the drainage ditch and 3 to 4 inches for the Kings River Ditch and Rebawood Ditches to the Point Hole 2 culvert crossing. Mowing shall include hand trimming and weedeating of obstacles and areas not accessible by mowers, including riprap erosion protection areas, inlet structures, and areas adjacent to drainage structures.

51567110.1 Exhibit F

- Maintenance Areas requiring hand trimming shall be maintained so that the height of grass or other vegetation does not exceed 16 inches. in height. Hand trimming adjacent to resident fences shall be required as part of regular mowing.
- B. <u>Fertilization.</u> Stuckey's shall perform fertilization of Maintenance Areas as further described in **Exhibit A.**
- C. Overseeding. Stuckey's shall overseed specified portions of the Maintenance Areas, as further described in **Exhibit A.**
- D. <u>Cleaning of Inlets.</u> Stuckey's shall clean out the inlets at Perry Oak and Sunny Shores Drive Condos as further described in **Exhibit A**.
- E. <u>Tree/Debris Removal.</u> Stuckey's shall collect, load, and haul brush, trash, discarded objects, and other debris found in the Maintenance Areas and dispose of the same in legal manner off of the District's property. Such debris pickup shall be performed on an as needed basis with prior approval of the Board.

Section 1.2 <u>Inspection and Reporting Services.</u> Stuckey's shall perform the following inspections and reporting services:

- A. <u>Inspections.</u> Stuckey's shall inspect the Maintenance Areas as provided in **Exhibit A** or more often as directed by the Board, and make a written report which Stuckey's shall promptly transmit to the District engineer. When possible, the report will include photographs of any areas requiring attention. Such areas include, but are not limited to, washouts, sink holes, absence of established vegetation on side slopes, silting in channels bottoms, damaged inlet structures and slope protection, debris and dumping in Maintenance Areas, improperly graded swales and maintenance berms, evidence of trespass, drainage facility blockages, and conditions of fences, gates, access ways, or other incidental facilities.
- B. <u>Special Reports.</u> Stuckey's shall inspect the Maintenance Areas as soon as a possible during or after extraordinary events such as hurricanes, tornadoes, and precipitation in excess of 10 year storm or disturbance of Maintenance Areas by others. Special inspection and reporting procedures shall be the same as those for regular inspections, except that Stuckey's shall advise the District engineer immediately if emergency work is needed and shall proceed with such work as provided in this Agreement.
- C. <u>Recommendations</u>. Each report shall include Stuckey's recommendations concerning maintenance of the Maintenance Areas. Each report shall also include recommendations for repair and maintenance of items found in the inspection, a schedule for performing the repair or maintenance, and a cost estimate. If Stuckey's finds a substantial repair or maintenance deficiency in the

- inspection, Stuckey's shall notify the District's engineer so that he or she can view the deficiency prior to the next Board meeting.
- D. <u>Coordination of Reporting with the Engineer</u>. Stuckey's shall keep the District's engineer apprised of its activities in the District and any conditions which require attention. Stuckey's shall consult with the District engineer about any technical issues concerning the Maintenance Areas or other areas of proposed work.
- E. <u>Attendance at Board Meetings.</u> Representatives of Stuckey's shall attend meetings of the Board if requested by the Board.

Section 1.3. <u>Repairs and Other Services</u>. Stuckey's shall perform the following repairs and other services. All such services shall be subject to any terms specified in the proposal approved by the Board and the terms of this Agreement.

- A. <u>Repairs Requiring Board Authorization</u>. All repairs other than emergency repairs shall require Board authorization. Stuckey's shall perform repairs authorized by the Board on a prompt basis after authorization.
- B. <u>Emergency Repairs</u>. Stuckey's shall proceed to make emergency repairs with authorization from the District engineer and a Board member.
- C. <u>Animal Control.</u> Stuckey's shall recommend to the Board any necessary animal control measures and shall either perform animal control services or obtain a proposal from another contractor performing animal control services to present to the District engineer.
- D. <u>Other Services.</u> The Board may authorize Stuckey's to perform any other improvement services. If authorized, Stuckey's will promptly provide such services.
- E. <u>Other Contractors.</u> The District reserves the right to solicit and receive bids from contractors other than the Stuckey's for all repair and rehabilitation work on the Maintenance Areas. Stuckey's shall coordinate its work with the work of the other District contractors.

ARTICLE II STUCKEY'S COVENANTS

Section 2.1 <u>Personnel Staffing.</u> Stuckey's shall retain experienced and skilled personnel for all services to be performed hereunder. Stuckey's shall furnish the equipment, materials, supplies, tools and other necessary means to perform the work in accordance with the Agreement. Stuckey's mowing equipment shall be in good repair and shall not damage grass below the 3-6 inch mowing height.

- Section 2.2. <u>Subcontracting.</u> Stuckey's may not subcontract the work described in this Agreement to any other person or company without prior written consent of the District.
- Section 2.3 <u>Work Performance.</u> Stuckey's shall perform the work under this agreement in a skilled, professional and workmanlike manner and shall use reasonable diligence in the services to be undertaken pursuant to this Agreement. Stuckey's shall respond to inquiries from District residents or the public in a prompt and professional manner, so as to promote good relations between the District and its residents, and report such communications to the District engineer.
- Section 2.4 <u>Regulatory Requirements</u>. All work will be done in strict compliance with all applicable City, County and State rules, regulations and laws, and any codes which may apply to the work. Stuckey's will obtain all permits and licenses required for its work and will be responsible for securing inspections and approvals of its work from any authority having jurisdiction over Stuckey's work.
- Section 2.5. <u>Health and Safety Standards.</u> Stuckey's shall observe and comply with all applicable federal, state and local health and safety laws and regulations.
- Section 2.6. <u>Inspection.</u> The District's engineer or operator shall have the right to inspect and review all work under this Agreement.
- Section 2.7. <u>Damage Caused by Mowing.</u> Without limiting the District's remedies for damages stipulated elsewhere in this Agreement or at law, Stuckey's agrees to repair at its expense the following specific damages if caused by Stuckey's operations: Stuckey's shall restore ruts and scalped areas to original grade and revegetate. Stuckey's shall repair any inlet structures or other properties damaged during mowing.
- Section 2.8. <u>Reseeding.</u> Stuckey's agrees to reseed at its own cost an area previously seeded by Stuckey's in which the seed has failed to germinate, except when such failure to germinate is due to unusual events of extreme weather.
- Section 2.9. <u>Insurance</u>. Following execution of this agreement, Stuckey's shall furnish the District with certificates of insurance with a qualified company, and will maintain, during the term of this Agreement, the following insurance coverage:

 - 2. Commercial General Liability......\$1,000,000
 - 3. Vehicle liability coverage for bodily injury and property damages, combined single limit......\$1,000,000

Section 2.10. Indemnification. STUCKEY'S RELEASES AND AGREES NOT TO SUE AND SHALL DEFEND, INDEMNIFY AND HOLD HARMLESS THE DISTRICT AND ITS OFFICERS AND DIRECTORS AND THEIR SUCCESSORS AND ASSIGNS (COLLECTIVELY THE "INDEMNIFIED PARTIES") FROM EVERY SUIT, ACTION, CLAIM, ACTUAL LOSS, DAMAGE, INJURY, COST, EXPENSE, JUDGMENT OR LIABILITY SUSTAINED OR INCURRED BY THE INDEMINIFIED PARTIES OF EVERY KIND OR CHARACTER WHATSOEVER, IN CONTRACT, TORT OR OTHERWISE, DIRECT OR INDIRECT, INCLUDING INCIDENTAL, SPECIAL AND CONSEQUENTIAL DAMAGES, FOR BODILY INJURY, DEATH, PROPERTY DAMAGE OR ECONOMIC LOSS RESULTING FROM STUCKEY'S, OR STUCKEY'S SUBCONTRACTOR'S, PERFORMANCE OF THE WORK TO BE PERFORMED UNDER THIS AGREEMENT.

ARTICLE 3 COMPENSATION

- Section 3.1. <u>Fees.</u> The District will pay Stuckey's for work performed in accordance with the rate schedule on **Exhibit A**.
- Section 3.2. <u>Invoices.</u> Stuckey's will submit monthly invoices to the District for work performed during the previous month. The date each task was performed shall be notated on each invoice. Invoices shall be submitted as follows, with a copy to the District engineer:

Myrtle Cruz, Inc. 3401 Louisiana, Suite 400 Houston, Texas 77002 Karrie kay@mcruz.com

Section 3.3. <u>Board Consideration</u>. The District will consider the invoice at its next regularly scheduled meeting. Stuckey's acknowledges that the District may not always meet monthly.

ARTICLE 4 MISCELLANEOUS

- Section 4.1. <u>Independent Contractor.</u> Stuckey's is not and shall never be construed as an employee of the District, but Stuckey's shall serve the District as an independent contractor of the District.
- Section 4.2. <u>Modification</u>. This Agreement represents the entire agreement between the parties and shall be subject to change or modification only with the mutual written consent of the Stuckey's and the District. It replaces all prior agreements between the parties relating to the subject matter hereof.
- Section 4.3. <u>Assignability</u>. This Agreement shall not be assignable without the written consent of Stuckey's or the District.

Section 4.4. <u>Term.</u> This Agreement shall be effective upon execution by both parties and terminate August 18, 2023 and shall continue thereafter from year to year; however, this Agreement may be terminated at any time without penalty by either party upon the giving of thirty (30) days advance written notice to the other party. The District will pay Stuckey's for all work which has been performed prior to the termination date in accordance with the terms of this Agreement.

Section 4.5. <u>Notice</u>. Such notice as may be required under this Agreement shall be in writing and shall be sent by regular mail, hand delivery, facsimile, electronic transmission, or overnight delivered to the intended party's address of record.

The address of record for Stuckey's is:

Stuckey's, LLC. P.O. Box 1204 Magnolia, TX 77353

The address of record for the District is:

Harris County Municipal Utility District No. 132 c/o Norton Rose Fulbright US LLP 1301 McKinney, STE 5100 Houston, Texas 77010

Section 4.7. <u>Waiver.</u> No waiver or waivers of any breach or default by a party hereto of any term, covenant or condition or liability hereunder of performance by the other party of any duty or obligation hereunder will be deemed a waiver thereof in the future, nor will any such waiver or waivers be deemed or construed to be a waiver of subsequent breaches or default of any kind, character or description, under any circumstance.

Section 4.8. <u>Parties of Interest.</u> This Agreement shall be for the sole and exclusive benefit of the parties hereto and shall never be construed to confer any benefit to any third party.

[EXECUTION PAGES FOLLOWS]

IN WITNESS WHEREOF, the parties hereto have executed this Agreement in multiple copies, each of equal dignity, as of the date set forth on the first page hereof.

HARRIS COUNTY MUNICIPAL UTILITY DISTRICT NO. 132

President, Board of Directors

STUCKEY'S, LLC

Shane Stuckey President

51567110.1

ATTEST:

Secretary, Board of Directors



EXHIBIT A HC MUD 132 - Maintenance Plan 2023

February 16, 2023

HC MUD 132 C/O: Norton Rose Fulbright 1301 McKinney, Suite 5100 Houston, Texas 77010

Accepted this _____ day of _____ 2023

Signature:

Firm/MUD:

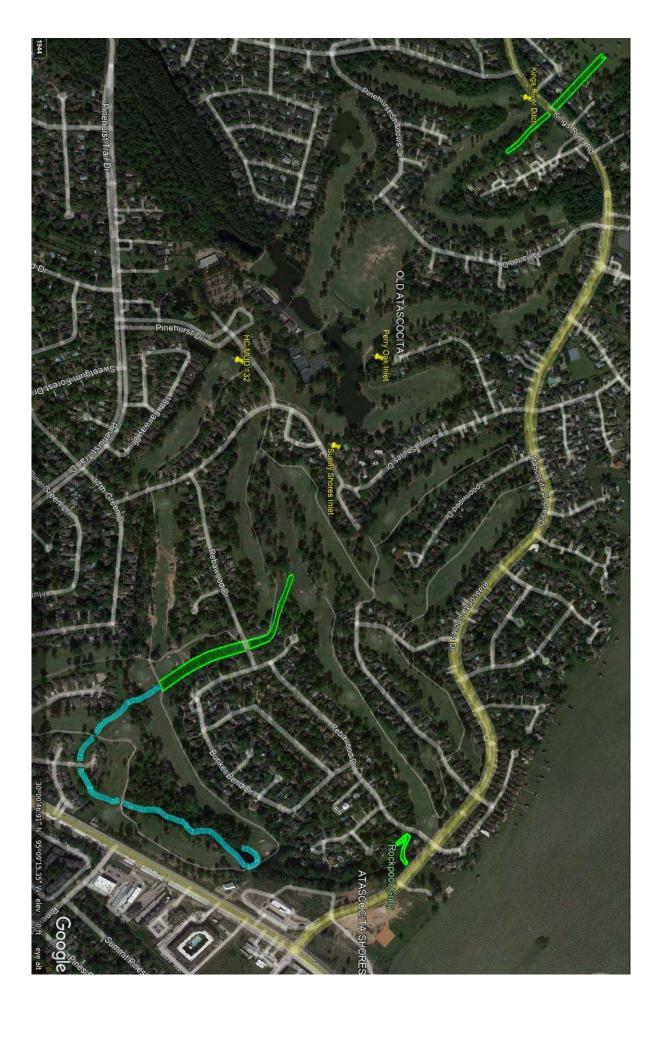
<u>Drainage Ditch (Blue Areas):</u> Tracked Mower / Hand Trimming – 4 EA @ \$4,975.00 / EA
Quarterly Inspection w Report – 4 EA @ \$625.00 / EA
Kings River Ditch / Rebawood Ditches to the Point Hole 2 culvert crossing. (Green Areas – 3.43 AC):
Ditch Mowing & Hand Work – 12 EA @ \$865.00 / EA
Spring Overseed & Fertilization – 3.43 AC @ \$725.00 / AC
Fall Overseed & Fertilization – 3.43 AC @ \$600.00 / AC
100# Annual Rye 400# 13-13 Fertilizer
Monthly Inspection (All Areas) – 12 EA @ \$175.00 / EA
Inlet Cleanings – 12 MO @ \$65.00 / MO
Trees, debris, & misc. items to be removed as directed by the board following quarterly inspections of channel.
Yearly Total
Sincerely,
SHANE STUCKEY
President

P.O. Box 1204 281-252-4727 office Magnolia, Texas 77353 www.4stuckeys.com 281-252-0517 fax

THIS PROPOSAL WILL BE HONORED BY STUCKEY'S IF ACCEPTED WITHIN THIRTY (30) CALENDAR DAYS

TAX EXEMPT YES NO

Print Name:





ENGINEER'S REPORT

Date: February 16, 2023

To: Harris County MUD No. 132 Board of Directors

From: Nicholas N. Bailey, P.E.

BGE, Inc.

8. Approve Engineer's Report:

a. Annual Tank Evaluations: Update

Tank	Next	Age/Last	Comments
	Evaluation	Recoat	
WP2 welded GST	Mar-23	2011/2022	2022: Full rehab completed in early 2022.
WP1 HPT1	Aug-23	1997/2018	2022: Exterior only. Good overall condition.
WP1 HPT3	Aug-23	2010/2018	2022: Exterior only. Good overall condition.
WP1 bolted GST	Aug-23	1996/2018	2022: Exterior and interior. Fair overall condition.
			No corrective action recommended at this time.
WP2 HPT1	Oct-23	2014	2022: Exterior only. Fair overall condition. No
			corrective action recommended at this time.
WP1 HPT2	Mar-23	1998/2022	2022: Full rehab completed in early 2022.
WP2 bolted GST	Oct-23	1994/Unknown	2022: Overall fair exterior condition with mild
			corrosion present. Exterior inspection only.
WP1 welded GST	Sept-23	2010	2022: Exterior and interior. Fair overall condition.
			No corrective action recommended at this time.
WP2 HPT2	May-23	2019	2022: Exterior only. Good overall condition.

We will begin the 2023 tank inspections next month.

Engineer's Report Harris County MUD No. 132 February 16, 2023 Page 2 of 4

b. Capital Improvement Projects:

i. Waterline Replacement, Phase 3: ACTION ITEM

The Notice to Proceed was issued on January 24 to the contractor, G&A Boring Direccional, LLC, Inc. They have mobilized to start work on the project. We are presenting and recommending approval of Pay Estimate No. 1 in the amount of \$142,193.35 (copy attached). Also attached is their lookahead schedule for the month of March.

The scope of Phase 3 includes Pinehurst of Atascocita Section 1, Pinehurst of Atascocita Section 9, and Golf Villas of Atascocita (Pinehurst of Atascocita Section 3, Reserve A). We have revised the construction plans to remove the two waterline interconnect tie-ins with HCMUD151 in Pinehurst of Atascocita Section 1 as discussed previously.

ii. Waterline Replacement, Phase 4: Update

We have now submitted the Phase 4 waterline replacement project for agency review. Phase 4 will fill in the remaining areas between the first three phases and will have a similar quantity of waterline replacement as Phase 3.

The scope of Phase 4 includes Pinehurst of Atascocita Section 7, Pinehurst of Atascocita Section 11, Atascocita Shores Section 3, and Atascocita Shores Section 5.

iii. Lift Station No. 1 Site Improvements: ACTION ITEM

The contractor, C3 Constructors, LLC, is substantially complete with the project. The gate was installed earlier this week, and TxDOT has installed the new driveway. We are presenting and recommending approval of Pay Estimate No. 3 in the amount of \$36,697.50 and an invoice in the amount of \$1,485.00 to Ninyo & Moore for construction materials testing services (copies attached).

The color of the new brick fence does not appear to exactly match the color of the existing brick. I asked the contractor about this issue and was told that they used the same fence subcontractor (Fencecrete) and the same model and model number as in the original fence. They said that it's the closest match available today and that the lot and die of a brick run is always a bit different. They also said that due to weather conditions over time, the new brick will look more and more like the older brick. I will present to the board a few pictures of the new and old brick.

Engineer's Report Harris County MUD No. 132 February 16, 2023 Page 3 of 4

iv. Drainage Channel Culvert Crossing near Point Hole 2: ACTION ITEM

The contractor, Specialty Construction TX, LLC, is complete with work on the project. We are presenting and recommending approval of Pay Estimate No. 1 & Final in the amount of \$96,836.30 and invoices in the amount of \$3,585.00 and \$1,185.00 to Ninyo & Moore for construction materials testing services (copies attached).

Also included with this report is an updated exhibit of the drainage channel, showing flowlines at the culvert crossing. There remains some standing water in the new culvert crossing due to higher flowlines in the downstream culverts.

v. Pine Green Lane Sanitary Sewer Replacement: Update

The Notice to Proceed was issued to the contractor, Bull-G Construction, LLC, on January 23. They will be mobilizing next week to begin construction.

The purpose of the project is to address multiple sags in the back-of-lot sanitary sewer line, which over time are causing clogs. The design includes a new, deeper sanitary sewer line in this area that can be installed via trenchless construction, with relatively minor impact on the surface.

Additional Drainage Areas: Update

Below is our list of areas of potential drainage improvements:

1. Drainage Channel Outfall to Atascocita Shores – Following a conversation last month with Eric Heppen of Harris County Precinct 3, we obtained additional survey topo shots of the drainage channel between the bulkhead/weir and the outfall at Atascocita Shores Drive. We need to clean up the data and send it to him to continue the dialogue regarding a possible partnership on improvements to the drainage channel.

c. Atascocita Joint Operations Board: Update

The board meets next Tuesday. The WWTP rehabilitation project is under construction.

Engineer's Report Harris County MUD No. 132 February 16, 2023 Page 4 of 4

- d. Development Plan Reviews: No Update
- e. Review and Authorize Capacity Commitments: No Update

ACTION ITEMS:

- 1. Approve Pay Estimate No. 1 for Waterline Replacement, Phase 3.
- 2. Approve Pay Estimate No. 3 for Lift Station No. 1 Site Improvements.
- 3. Approve Invoice to Ninyo & Moore for Lift Station No. 1 Site Improvements.
- 4. Approve Pay Estimate No. 1 & Final for Drainage Channel Culvert Crossing near Point Hole 2.
- 5. Approve Invoices to Ninyo & Moore for Drainage Channel Culvert Crossing near Point Hole 2.



February 8, 2023

Harris County MUD No. 132 c/o Myrtle Cruz Inc 3401 Louisiana Street, Suite 400 Houston, Texas 77002

Attention: Karrie Kay

Re: Pay Estimate No. 1
Harris County MUD 132
Waterline Replacement Phase 3
BGE Job No. 8552-00

Dear Ms. Kay:

Enclosed herewith is Pay Estimate No. 1 from G&A Boring Direccional, LLC for work performed on the referenced project for the period indicated. I have reviewed the quantities completed and submitted for payment, and recommend that this estimate be processed for payment. The enclosed estimate is for your further handling and processing.

Should you have any questions regarding this pay estimate, please contact me at 281-558-8700.

Sincerely,

Gary L. Goessler, PE Project Manager, Construction Management

TBPE Registration No. F-1046

cc: Guadalupe Gonzalez – G&A Boring Direccional, LLC
Kathleen Ellison – Norton Rose Fulbright US LLP
Jane Maher – Norton Rose Fulbright US LLP
Nick Bailey, PE – BGE
Kyle Adams, PE – BGE

Waterline Replacement Phase 3

Harris County MUD No. 132	c/o Myrtle Cruz Inc	3401 Louisiana Street, Suite 400	Houston Texas 77002
Owner:			

Carrie Kay
Attention: K

Guadalupe Gonzalez

Contractor: G&A Boring Direccional, LLC 10414 Peach Street

Houston, Texas 77093

01/24/23 - 01/31/23

8552-00

January 23, 2023

Attention:	Karr	Karrie Kay	Attention:	
Pay Estimate No.		8	BGE Job No.	_
Original Contract Amount: \$	69	2,421,293.15	Estimate Period:	_
Change Orders:	(A)		Contract Date:	-
Current Contract Amount:	69	2,421,293.15	Notice to Proceed:	-
Completed to Date:	69	157,992.61 C	Contract Time:	
Retainage 10%	69	15,799.26 T	Time Charged:	
Balance:	69	142,193.35 A	Approved Extensions:	
Less Previous Payments:	€9	E 2	Time Remaining:	

8 Calendar Days

270 Calendar Days

January 24, 2023

0 Calendar Days

262 Calendar Days

Recommended for Approval:

142,193,35

Current Payment Due:

Gary L. Goessler, PE

Project Manager, Construction Management TBPE Registration No. F-1046



January 31, 2023

Harris County MUD No. 132 c/o Myrtle Cruz Inc 3401 Louisiana Street, Suite 400 Houston, Texas 77002

Attention: Karrie Kay

Re: Pay Estimate No. 3
Harris County MUD 132
Lift Station No. 1 Site Improvements
BGE Job No. 9837-00

Dear Ms. Kay:

Enclosed herewith is Pay Estimate No. 3 from C3 Constructors, LLC for work performed on the referenced project for the period indicated. I have reviewed the quantities completed and submitted for payment, and recommend that this estimate be processed for payment. The enclosed estimate is for your further handling and processing.

Should you have any questions regarding this pay estimate, please contact me at 281-558-8700.

Sincerely,

Gary L. Goessler, PE Project Manager, Construction Management TBPE Registration No. F-1046

cc: Jay Newberry- C3 Constructors, LLC
Kathleen Ellison - Norton Rose Fulbright US LLP
Jane Maher - Norton Rose Fulbright US LLP
Nick Bailey, PE - BGE
Kyle Adams, PE - BGE

Lift Station No. 1 Site Improvements

Harris County MUD No. 132	c/o Myrtle Cruz Inc	3401 Louisiana Street, Suite 400	Houston, Texas 77002
Owner:			

ı			
į			

Attention: Karrie Kay

Attention: Jay Newberry

Contractor: C3 Constructors, LLC 502 W. Montgomery # 515

Willis, Texas 77378

Pay Estimate No.	က		BGE Job No.	9837-00
Original Contract Amount:	69	175,000.00	Estimate Period:	12/16/22 - 01/31/23
Change Orders:	€9	21,570.00	Contract Date:	August 11, 2022
Current Contract Amount:	69	196,570.00	Notice to Proceed:	August 22, 2022
Completed to Date:	69	178,070.00	Contract Time:	90 Calenda
Retainage 10%	69	17,807.00	Time Charged:	162 Calenda
Balance:	€9	160,263.00	Approved Extensions:	0 Calenda
Less Previous Payments:	69	123,565.50	Time Remaining:	-72 Calenda
Current Payment Due:	69	36,697.50		

90 Calendar Days

162 Calendar Days

0 Calendar Days

-72 Calendar Days

Recommended for Approval:

Gary L. Goessler, PE

Project Manager, Construction Management TBPE Registration No. F-1046



INVOICE

Mr. Nick Bailey, PE BGE 1450 Lake Robbins Drive, Suite 310 The Woodlands, TX 77380

January 20, 2023

Project No:

700806007

Invoice No:

269660

Construction Materials Testing and Observation Services
Harris County MUD No. 132 Lift Station No. 1 Driveway Replacement
FM 1960 East and Pine Echo Drive
Humble, Texas

Invoice for materials testing services for the referenced project through December 30, 2022. Services included field services, laboratory testing, report preparation and project management.

Tax ID No. 33-0269828

Professional Services

Task	01	Field Services				
			Hours	Rate	Amount	
Tec	chnician					
	Camara, George	12/7/2022	4.00	60.00	240.00	
	Mendez, Everardo	12/6/2022	6.00	60.00	360.00	
	Tofte, Richard	11/30/2022	4.00	60.00	240.00	
	Totals		14.00		840.00	
	Total Lai	bor				840.00
Task	04	Data Processing				
			Hours	Rate	Amount	
	o/Environmental Assis	tant				
	Denton, Dominique	12/14/2022	.25	55.00	13.75	
	Totals		.25		13.75	
	Total Lal	bor				13.75
Task	11	Project Coordination				
= .			Hours	Rate	Amount	
	cipal Engineer/Geolog					
	Sunderwala, Jay	11/30/2022	.25	180.00	45.00	
	Sundcrwala, Jay	12/7/2022	.25	180.00	45.00	
	d Operations Manager					
	Keys, Joe	11/30/2022	.50	105.00	52.50	
ŀ	Keys, Joe	12/6/2022	.50	105.00	52.50	



Ge	otechnical	& E	nvironmental	Sciences	Consultants

Project	700806007	BGE/HCMUD 132 L	S NO. 1 DR	IVEWAY/CMT I	Invoice	269660
	Keys, Joe nician	12/7/2022	.25	105.00	26.25	
J	ohnson, Andrew	12/1/2022	.25	60.00	15.00	
	ohnson, Andrew	12/7/2022	.25	60.00	15.00	
	Totals		2.25		251.25	
	Total Lab	or				251.25
Task	17	Laboratory Testing				
Com	pressive Strength Total Uni	ts	4.0 Tes	sts @ 20.00	80.00 80.00	80.00
Task	21	Reimbursables				
	Vehicle Usage This F Density Gauge	Period	14.0 Hou	rs @ 15.00	210.00	
12/30/	2022		6.0 Hou	rs @ 15.00	90.00	
	Total Uni	ts			300.00	300.00
		TOTAL THIS INV	OICE			\$1,485.00

Contract Summary

Previously Invoiced	\$3,103.75
Amount This Invoice	\$1,485.00
Total Invoiced	\$4,588.75
Contract Amount	\$6,300.00
Funds Remaining	\$1,711.25
Percent Billed	73%



January 23, 2023

Harris County MUD No. 132 c/o Myrtle Cruz Inc 3401 Louisiana Street, Suite 400 Houston, Texas 77002

Attention: Karrie Kay

Re: Pay Estimate No. 1-Final
Harris County MUD 132
Golf Hole 2 Culvert Crossing Replacement

BGE Job No. 10154-00

Dear Ms. Kay:

Enclosed herewith is Pay Estimate No. 1-Final from Specialty Construction TX, LLC for work performed on the referenced project for the period indicated. I have reviewed the quantities completed and submitted for payment, and recommend that this estimate be processed for payment. The enclosed estimate is for your further handling and processing.

Should you have any questions regarding this pay estimate, please contact me at 281-558-8700.

Sincerely,

Gary L. Goessler, PE Project Manager, Construction Management TBPE Registration No. F-1046

cc: Bob Toumajian – Specialty Construction TX, LLC Kathleen Ellison – Norton Rose Fulbright US LLP Jane Maher – Norton Rose Fulbright US LLP Nick Bailey, PE – BGE

Golf Hole 2 Culvert Crossing Replacement

Owner: Harris County MUD No. 132
c/o Myrtle Cruz Inc
3401 Louisiana Street, Suite 400
Houston, Texas 77002

Attention: Karrie Kay

Pay Estimate No. 1-Final
Original Contract Amount: \$ 88,950.00

Change Orders: \$ 4,550.00

Current Contract Amount: \$ 93,500.00

Completed to Date: \$ 96,836.30

 Retainage
 0%
 \$

 Balance:
 \$
 96,836.30

Current Payment Due: \$ 96,836.30

Less Previous Payments:

Recommended for Approval:

Gary L. Goessler, PE
Project Manager, Construction Management

TBPE Registration No. F-1046

Contractor: Specialty Construction TX, LLC

4722 Oakshire Drive

Houston, Texas 77027

Attention: Bob Toumajian

BGE Job No. 10154-00

Estimate Period: 12/05/22 - 01/23/23

Contract Date: November 30, 2022

Notice to Proceed: December 5, 2022

Contract Time: 30 Calendar Days

Time Charged: 49 Calendar Days

0 Calendar Days

Approved Extensions:

Time Remaining: -19 Calendar Days

Acknowledged for Specialty Construction TX, LLC:

By.

de: Salwan Toumajian - Owner

Date: 1/24/2023



INVOICE

HARRIS COUNTY MUNICIPAL UTILITY DISTRICT NO. 132

c/o Mr. Nick Bailey, PE

1450 Lake Robbins Drive, Suite 310

The Woodlands, TX 77380

January 10, 2023

Project No:

700806009

Invoice No:

269262

Construction Materials Testing and Observation Services Harris County MUD No. 132 Golf Hole 2 Culvert Crossing Replacement Rebawood Drive and Legend Oaks Drive Humble, Texas

Invoice through December 30, 2022 for materials testing services for the above referenced project. Our services included, field services, laboratory testing, report preparation, and project management.

Tax ID No. 33-0269828

Professional Services

Task	01	Field Services				
			Hours	Rate	Amount	
Te	chnician					
	Carrizales, David	12/29/2022	4.00	60.00	240.00	
	Carrizales, David	12/30/2022	4.00	60.00	240.00	
	Cordova, Marco	12/8/2022	6.00	60.00	360.00	
	Nekoranec, Philip	12/8/2022	4.00	60.00	240.00	
	Totals		18.00		1,080.00	
	Total Labo	or				1,080.00
Task	04	Data Processing				
			Hours	Rate	Amount	
Ge	o/Environmental Assista	nt				
	Denton, Dominique	12/12/2022	.25	55.00	13.75	
Da	ita Processor					
	Hooper, Tiffany	11/14/2022	50	55.00	27.50	
	Schuhmacher, Lauren	11/11/2022	50	55.00	27.50	
	Schuhmacher, Lauren	11/29/2022	50	55.00	27.50	
	Schuhmacher, Lauren	11/30/2022	.25	55.00	13.75	
	Schuhmacher, Lauren	12/12/2022	.25	55.00	13.75	
	Schuhmacher, Lauren	12/15/2022	.25	55.00	13.75	
	Totals		2.50		137.50	
	Total Labo	or				137.50
Task	11	Project Coordination				



Project

700806009

BGE/HCMUD132 GOLF HOLE 2 CULVERT Invoice

269262

XNG/CMT

		Hours	Rate	Amount	
Principal Engineer/Geologis	t/Scientist				
Sunderwala, Jay	11/14/2022	.25	180.00	45.00	
Sunderwala, Jay	11/22/2022	.25	180.00	45.00	
Sunderwala, Jay	11/29/2022	.25	180.00	45.00	
Sunderwala, Jay	12/8/2022	.25	180.00	45.00	
Sunderwala, Jay	12/22/2022	,25	180.00	45.00	
Sunderwala, Jay	12/27/2022	.25	180.00	45.00	
Field Operations Manager					
Nekoranec, Philip	12/5/2022	2.00	105.00	210.00	
Nekoranec, Philip	12/7/2022	1.00	105.00	105.00	
Nekoranec, Philip	12/8/2022	1.00	105.00	105.00	
Nekoranec, Philip	12/9/2022	.50	105.00	52.50	
Nekoranec, Philip	12/12/2022	1.00	105.00	105.00	
Technician					
Johnson, Andrew	12/12/2022	.25	60.00	15.00	
Totals		7.25		862.50	
Total Labo	r				862.50
Task 13	Client Conference				
		Hours	Rate	Amount	
Field Operations Manager					
Nekoranec, Philip	11/29/2022	3.00	105.00	315.00	
Totals		3.00		315.00	
Total Labor	r				315.00
Task 17	Laboratory Testing				
Comp. StrengthCement Stal	bilized Sand	4.0 Tes	sts @ 80.00	320.00	
Standard Proctor Density - T			ts @ 255.00	510.00	
Total Units			•	830.00	830.00
Task 21	Reimbursables				
Field Vehicle Usage					
12/30/2022		18.0 Hoเ	urs @ 15.00	270.00	
Nuclear Density Gauge		0.011	0.45.00	00.00	
12/30/2022 Total Units	1	6.0 Hot	urs @ 15.00	90.00 360.00	360.00
					AA HOT OT
	TOTAL THIS INV	OICE			\$3,585.00

Contract Summary

Previously Invoiced \$0.00 Amount This Invoice \$3,585.00



Project

700806009

BGE/HCMUD132 GOLF HOLE 2 CULVERT XNG/CMT

Invoice

269262

Total Invoiced
Contract Amount

\$3,585.00 \$8,600.00

Funds Remaining

\$5,015.00 42%

Percent Billed



INVOICE

HARRIS COUNTY MUNICIPAL UTILITY DISTRICT NO. 132 c/o Mr. Nick Bailey, PE 1450 Lake Robbins Drive, Suite 310 The Woodlands, TX 77380 February 6, 2023

Project No:

700806009

Invoice No:

270308

Construction Materials Testing and Observation Services
Harris County MUD No. 132 Golf Hole 2 Culvert Crossing Replacement
Rebawood Drive and Legend Oaks Drive
Humble, Texas

Invoice for materials testing services for the above referenced project. Our services included, field services, laboratory testing, report preparation, and project management.

Tax ID No. 33-0269828

Professional Services through January 27, 2023

01	Field Services				
		Hours	Rate	Amount	
chnician					
Comley, Derek	1/6/2023	6.00	60.00	360.00	
Savage, Brian	1/7/2023 Ovt	4.00	90.00	360.00	
Totals		10.00		720.00	
Total Labo	r				720.00
04	Data Processing				
		Hours	Rate	Amount	
o/Environmental Assista	nt				
Denton, Dominique	1/13/2023	.25	55.00	13.75	
ta Processor					
Schuhmacher, Lauren	1/5/2023	.25	55.00	13.75	
Schuhmacher, Lauren	1/9/2023	.25	55.00	13.75	
Schuhmacher, Lauren	1/26/2023	.25	55.00	13.75	
Totals		1.00		55.00	
Total Labo	r				55.00
11	Project Coordination				
		Hours	Rate	Amount	
-					
Sunderwala, Jay	1/6/2023	.25	180.00	45.00	
	chnician Comley, Derek Savage, Brian Totals Total Labo 04 o/Environmental Assistan Denton, Dominique a Processor Schuhmacher, Lauren Schuhmacher, Lauren Totals Total Labo 11	chnician Comley, Derek 1/6/2023 Savage, Brian 1/7/2023 Ovt Totals Total Labor 04 Data Processing o/Environmental Assistant Denton, Dominique 1/13/2023 a Processor Schuhmacher, Lauren 1/5/2023 Schuhmacher, Lauren 1/9/2023 Schuhmacher, Lauren 1/9/2023 Totals Total Labor 11 Project Coordination	Comley, Derek 1/6/2023 6.00 Savage, Brian 1/7/2023 Ovt 4.00 Totals 10.00 Total Labor 04 Data Processing Hours O/Environmental Assistant Denton, Dominique 1/13/2023 2.5 a Processor Schuhmacher, Lauren 1/9/2023 2.5 Schuhmacher, Lauren 1/9/2023 2.5 Schuhmacher, Lauren 1/26/2023 2.5 Schuhmacher, Lauren 1/26/2023 2.5 Totals 1.00 Total Labor 11 Project Coordination Hours	Comley, Derek 1/6/2023 6.00 60.00 Savage, Brian 1/7/2023 Ovt 4.00 90.00 Totals 10.00 Total Labor 04 Data Processing Hours Rate O/Environmental Assistant Denton, Dominique 1/13/2023 25 55.00 a Processor Schuhmacher, Lauren 1/5/2023 25 55.00 Schuhmacher, Lauren 1/9/2023 25 55.00 Schuhmacher, Lauren 1/26/2023 25 55.00 Totals 1.00 Total Labor 11 Project Coordination Hours Rate O/Environmental Assistant 1/26/2023 25 55.00 Schuhmacher, Lauren 1/9/2023 25 55.00 Schuhmacher, Lauren 1/26/2023 25 55.00 Schuhmacher, Lauren 1/2	Hours Rate Amount Comley, Derek 1/6/2023 6.00 60.00 360.00 Savage, Brian 1/7/2023 Ovt 4.00 90.00 360.00 Totals 10.00 720.00 Total Labor 04 Data Processing Hours Rate Amount O/Environmental Assistant Denton, Dominique 1/13/2023 25 55.00 13.75 a Processor Schuhmacher, Lauren 1/5/2023 25 55.00 13.75 Schuhmacher, Lauren 1/9/2023 25 55.00 13.75 Schuhmacher, Lauren 1/26/2023 25 55.00 13.75 Totals 1.00 55.00 Total Labor 11 Project Coordination Hours Rate Amount Hours Rate Amount




Geotechnica	d & Environ	mental Scieni	ces Consultants

Project	700806009	BGE/HCMUD132 G XNG/CMT	OLF HOLE	2 CULVERT	Invoice	270308
Field	Operations Manager					
N	ekoranec, Philip	1/6/2023	.50	105.00	52.50	
N	ekoranec, Philip	1/9/2023	.50	105.00	52.50	
Techr	nician					
Jo	ohnson, Andrew	1/4/2023	.25	60.00	15.00	
Jo	ohnson, Andrew	1/9/2023	.25	60.00	15.00	
	Totals		1.75		180.00	
	Total Lab	or				180.00
Task	17	Laboratory Testing				
Comp	ressive Strength		4.0 Tes	sts @ 20.00	80.00	
	Total Uni	ts		Ü	80.00	80.00
Task	21	Reimbursables				
Field '	Vehicle Usage This F	Period	10.0 Hou	ırs @ 15.00	150.00	
	Total Uni			•	150.00	150.00
		TOTAL THIS INV	OICE			\$1,185.00

Contract Summary

Previously Invoiced	\$3,585.00
Amount This Invoice	\$1,185.00
Total Invoiced	\$4,770.00
Contract Amount	\$8,600.00
Funds Remaining	\$3,830.00
Percent Billed	55%





timstine@earthlink.net

From:

MW@cimaff.com

Sent:

Thursday, February 16, 2023 6:13 AM

To:

Tim Stine

Subject:

FW: HCMUD132 - Lift Station No. 1 Fence

Attachments:

20230111_094022.jpg; 20230111_093919.jpg; 20230111_094010.jpg; Sub Rev Rpt

09.pdf; IMG_0694.HEIC

Tim, as we discussed, I stopped by Lift Station #1 to look at the new work. I added one additional picture attachment. At this point, I can't accept the brick "die lot" explanation for the obvious mis-match. It doesn't appear to me that the contractor fulfilled the requirement of "The contractor is responsible to color match the new brick fence with the existing brick fence on site." Also, it's difficult for me to accept "time fade" as a solution.

I suggest that we defer contractor payment this month, meet directly with the brick supplier on location next week to get a first-hand explanation as to what brick product was and is available. I'm sure that they have addressed these issues before and can offer some positive solutions.

I will be available next Tuesday through the remainder of the week to meet on-site if you like.

Regards, MW

From: timstine@earthlink.net <timstine@earthlink.net>

Date: Sunday, February 12, 2023 at 4:59 PM

To: Mike Whitaker < MW@cimaff.com>

Subject: FW: HCMUD132 - Lift Station No. 1 Fence

Your info:

From: Nick Bailey <NBailey@bgeinc.com>
Sent: Wednesday, February 8, 2023 8:56 AM
To: Tim Stine <timstine@earthlink.net>
Subject: HCMUD132 - Lift Station No. 1 Fence

Tim,

After our discussion on Monday, I went back and looked at the pictures I've taken of the new lift station fence, and I reached out to the contractor. I didn't notice it when I was onsite, but I do see now (from the attached pictures) that the new brick fence has some bricks with colors that are slightly darker than the existing bricks.

Our approved submittal for the fence brick says that it's the contractor's responsibility to match the color of the existing fence. I reached out to the contractor about this issue and received the following comments:

We used the same subcontractor that originally constructed the fence, Fencecrete. They submitted the same model and model number of brick as the original fence. This is always the case with an older brick fence because the lot and die of a brick run is always a little difference, then you have the years in the sun weather conditions etc. over time the new brick will look more and more like the older brick that has been exposed to the elements.

The brick we used is the closest match that is available today. I know it is not a perfect match because it is not the same lot and die run as the original.

I hope they understand how the brick manufacturing process works and how well the brick actually does match compared to the other options available on the market today.

The good news with this brick is that it came from the same manufacturer. That means the aging characteristics of the brick will be similar to the original brick. The longer it is exposed to the elements the more it will match the existing. In a couple years you will not be able to tell the difference between the old and new brick.

My opinion is that the difference in color isn't significant enough to require the contractor to remove and replace the new brick fence. I do agree with them that the new brick color will fade over time due to sun and rain, to the point where it will more closely match the older, existing brick.

Nick


Nicholas N. Bailey, PE Senior Project Manager


Associate


Direct: 832-592-2725 **Cell:** 832-444-5923



Serving. Leading. Solving.™







C3 Constructors 502 W. Montgomery #515 Willis, Texas 77378

Phone: 346-616-4372

10/11/2022

SUBMITTAL NO

DATE:

009

PROJECT:

Harris County MUD 132

Lift Station No. 1 Driveway Replacement

TO:

BGE, Inc.

10777 Westheimer Rd. Ste. 400

Houston, TX 77042

PHONE:

832-592-2725

ATTENTION: Nicholas N. Bailey, PE



3
Constructors

WE ARE SENDING:		SUBMITTED FOR:	ACTION TAKEN:	عرفاف والمرا
Shop Drawings / Product Data	х	Approval	Approved as Submitted	
Letter	х	Your Use	Approved as Noted	
Prints		As Requested	Returned	
Change Order	х	Review and Comment	Resubmit	
Plans			Submit	
Samples		SENT VIA:	Returned After Loan	
Specifications	х	Attached	Returned for Corrections	
x Other:		Separate Cover Via	Due Date:	

ITEM NO.	COPIES	DOC TY	DESCRIPTION	STATUS
	1	1 Subr 9 Su	ubmittal No. 9 - Brick	OPEN

A brick sample has been delivered to the Houston office. The contractor is responsible to color match the new brick

Action:

fence with the existing brick fence on site.

No Exceptions Taken


Review by BGE is only for general conformance with design concepts of the project and/or general compliance with the Contract Contractor is responsible for ensuring documents meet the contract requirements; for confirming and correlating dimensions at job site; for providing and verifying information pertaining to fabrication processing and/or construction techniques; for ensuring the work and materials conform to the contract requirements and they are fit for the intended purpose and are done in a good and workmanifile manner; and for coordinating the work at all trades. BGE review of submittals and shop drawings shall not relieve the Contractor; Subcontractors, and/or Material Suppliers of responsibility for deviation from requirements of the Contract Documents; for errors and/or omissions within these documents or shop drawings; or for supply of defedymentariation overkmanship. supply of defective materials or workmanship.

BGE, Inc. TBPE FIRM REG. NO. F-1046 Project Name: LS_No_1_Site_Improvements
Project Number: 9837-00
Date: 10/12/2022

Kyle Adams

Signed:

Jay Newberry



LEGEND

- 1 REBAWOOD DRIVE CROSSING 60" RCP FL 54.76
- 2 EXISTING 7' X 4' RCB CROSSING: FL 53.52
- 3 EXISTING 60" CMP OUTFALL: FL 52.41
- 4 EXISTING (2) 66" CMP CROSSING: FL 53.86
- 5 EXISTING (2) 60" RCP CULVERT CROSSING: FL 53.13
- 6 EXISTING (2) 66" & (2) 48" CMP CROSSING: FL 52.75
- 7 WEIR / BULKHEAD: ELEVATION 52.70







BGE, Inc. 10777 Westheimer, Suite 400, Houston, TX 77042 Tel: 281-558-8700 ● www.bgeinc.com TBPE Registration No. F-1046

HCMUD132 OVERALL DRAINAGE LAYOUT

 Scale:
 Job No.:

 NTS
 10154-00

Date: 9-22

Exhibit:

G:\TXH\Projects\Districts\HCMUD132\10154-00-Point Hole 2 Drainage Channel'